



Scan with Camera for meeting information

## **Board of Directors Meeting**

LOCATION: Dayton Realtors, 1515 S. Main St., Dayton, OH 45409

DATE/TIME: Thursday, June 6, 2024 at 9:00 a.m.

<u>Agenda</u>

	<u>ltem</u>	Topic	<u>Pg</u>	<u>Est.</u> Time	Presenter
	I.	Call to Order, Introductions and Pledge of Allegiance		9:00	Sara Lommatzsch
*	١١.	Approval of May 2, 2024 – Meeting Minutes	2	9:05	Sara Lommatzsch
	III.	Public Comment Period on Action Items		9:10	Sara Lommatzsch
	IV.	RTPO (REGIONAL TRANSPORTATION PLANNING ORGAN	IIZATIO	ON) ACT	ION ITEMS
*		<ul> <li><u>Resolution 24-019</u>: Adoption of 2050 Regional Transportation Plan and Summary of Public Participation Meetings (March 25-27, 2024)</li> </ul>	6	9:15	Ana Ramirez
*		B. Endorsement of ODOT District 8 – PRE I-70 Widening Project TRAC Application	26	9:30	Ana Ramirez
	V.	MPO (METROPOLITAN PLANNING ORGANIZATION) ACTIO	ON ITE	MS	
*		<ul> <li><u>Resolution 24-020</u>: Recommended Adoption of Amendment #8 to MVRPC's SFY 2024-2027 Transportation Improvement Program (TIP)</li> </ul>	28	9:35	Paul Arnold
	VI.	INFORMATION ITEMS			
*		A. Greater Region Mobility Initiative (GRMI) Plan Update 2024	51	9:40	Serena Anderson
*		B. Air Quality Awareness & Rideshare Program Update	68	9:55	Laura Dent
*	VII.	EXECUTIVE DIRECTOR'S REPORT	89	10:25	Brian Martin
	VIII.	ADJOURNMENT		10:30	Sara Lommatzsch
		* Attachment/ All Information is available on the MI/PPC	Commit	too Conto	r.

\* Attachment/ All Information is available on the <u>MVRPC Committee Center</u> Interpreters for hearing-impaired individuals are available upon request; requests should be made at least one week ahead.

The Board will observe a summer recess, and there will not be a July meeting. The next meeting is scheduled for <u>Thursday, August 1st.</u>



10 North Ludlow St., Suite 700 Dayton, Ohio 45402

## **MVRPC Glossary**

Here you'll find a collection of frequently used terms within the Miami Valley Regional Planning Commission. These terms are often heard during our agency meetings and will be particularly relevant in this month's Board meeting. Whether you're new to MVRPC or just looking for a refresher, this glossary is designed to help you navigate the language of MVRPC with ease and understand the discussions more effectively.

Term	Definition
AQA	Air Quality Alert
CMAQ	Congestion Mitigation and Air Quality Improvement Program
GRMI	Greater Region Mobility Initiative
RAPCA	Regional Air Pollution Control Agency
RTPO	Regional Transportation Planning Organization (Darke, Preble, Shelby County Jurisdictions)
RTPOSC	The RTPO Steering Committee (RTPOSC) is responsible for working with the Executive Director and to advise the Board of Directors on technical issues or other delegated and assigned matters in the RTPO jurisdictions of Darke, Preble, and Shelby Counties.
TIP	Transportation Improvement Program (see page 29 for the full TIP terminology chart)

To see the complete glossary of MVRPC terms, please click here.



t: 937.223.6323 f: 937.223.9750 TTY/TDD: 800.750.0750 mvrpc.org

10 North Ludlow St., Suite 700 Dayton, Ohio 45402

## **MEMORANDUM**

To: Board of Directors

From: Brian O. Martin, AICP

**Date**: June 6, 2024

Subject: Board Member Voting Status

To determine which items you are eligible to vote on, please check your voting status on the back of your name tent , or you can find it in the <u>2024 MVRPC Board of Directors Voting</u> <u>Roster</u>.

	VOTING STATUS DESCRIPTIONS	
Туре	Description	*Agenda Items Eligible to Vote on
RPC	All Members located within the Miami Valley Region that satisfactorily demonstrate to the Board of Directors that their organizations are regionally significant may nominate or appoint individuals to the Board of Directors to approve all Regional Planning Commission (RPC) action items.	<ul><li> Approval of Minutes</li><li> RPC Action Items</li></ul>
	(Darke, Preble, Shelby County Jurisdictions)	
RTPO	Only those governmental members located within the RTPO Planning Area and paying the assessment required for participation in the RTPO function may vote on issues related to the Commission's duties and responsibilities as an RTPO; This also includes the one to three members representing non/other governments who were chosen by a caucus to represent the RTPO.	<ul> <li>Approval of Minutes</li> <li>RPC Action Items</li> <li>RTPO Action Items</li> </ul>
	(Greene, Miami, Montgomery, Warren County Jurisdictions)	
МРО	Only those governmental members located within the Metropolitan Planning Organization (MPO) Planning Area and paying the assessment required for participation in the MPO function may vote on issues related to the Commission's duties and responsibilities as an MPO; This also includes the three members representing non/other governments who were chosen by a caucus to represent the MPO.	<ul> <li>Approval of Minutes</li> <li>RPC Action Items</li> <li>MPO Action Items</li> </ul>

#### MIAMI VALLEY REGIONAL PLANNING COMMISSION BOARD OF DIRECTORS MINUTES

## Dayton Realtors 1515 S. Main St., Dayton, OH 45409

## **Members/Voting Alternates**

John Agenbroad, City of Springboro Chrisonna Anderson-Lutz, Greene County Eng. Sheila Back, Jefferson Township Mike Barhorst, City of Sidney Scott Brown, ODOT District 8 John Bruns, City of Union Donald Burchett, City of Moraine Steve Byington, City of Oakwood Nancy Byrge, City of Huber Heights Brenda Carroll, Village of Pleasant Hill Chris Celek, DriveElectric Dayton Debi Chess, Dayton Metro Library Ryan Delk, City of Greenville Rick Dobson, City of West Carrollton Judy Dodge, Montgomery County Joanna Garcia. City of Beavercreek Vanessa Glotfelter, Montgomery County TID Georgeann Godsey, Harrison Township Richard Gould, Greene County Joseph Graves, Troy Area Chamber of Com. Karen Hesser, Five Rivers MetroParks Walt Hibner, CenterPoint Energy Larry Holmes, Darke County Brian Housh, Village of Yellow Springs Jeff Jones, City of Germantown Matt Joseph, City of Dayton Chuck Letner, City of Brookville MaryLynn Lodor, Miami Conservancy District Sara Lommatzsch, City of Riverside Brian Lunne, Washington Township Kristen Marks, Centerville-Washington Park Dist. Ted S. Mercer. Miami County Scott Miller, Xenia Township Marvin Moeller, Sugarcreek Township Marilan Moir. Miami Township, Greene Co. Robin I. Oda, City of Troy Yvette Page, City of Trotwood Julie Reese, Bethel Township Robert Ruzinsky, Greater Davton RTA Scott Schmid, ODOT District 7 Woody Stroud, Greene County Transit Rachael Vonderhaar, Preble County Debborah Wallace, Beavercreek Township

May 2, 2024 9:00 AM

#### **Other Alternates/Guests**

Clint Allen, City of Fairborn Bill Brock, CT Consultants Mike Bowers, Darke County Elmer Dudas, City of Springboro Adele Evans, ODOT Sarah Hippensteel-Hall, Miami Conservancy Dist. Tommy McGuffey, Jefferson Township George J. Rocheleav, Concerned Citizen Kevin Stokes, Village of Yellow Springs Patrick Titterington, City of Troy Mariah Vogelgesong, City of Centerville Roland Winburn, Harrison Township

## MVRPC Staff

Paul Arnold Elizabeth Baxter Brad Daniel Chanda Davis Laura Dent Savannah Diamond Jessi Hansen Martin Kim Leslie King Mike Lucas Brian Martin Tiffany Thomas Tracy Troxel Megan Young

The Miami Valley Regional Planning Commission Board of Directors met on May 2, 2024 at 9:00 a.m. at Dayton Realtors, 1515 S. Main Street, Dayton, OH 45409. All members and news media were notified of the meeting pursuant to the Sunshine Law.

## I. INTRODUCTIONS

Chairperson Lommatzsch called the meeting to order at 9:08 a.m. Self-introductions were made and a quorum was confirmed for the Miami Valley Regional Planning Commission's Board of Directors meeting. The Pledge of Allegiance was recited.

Chairperson Lommatzsch congratulated Mr. Martin on receiving the President's Award for Excellence in Governance at the United Way Big Thanks event on May 1, 2024. She thanked Mr. Martin for his service to the region.

## II. APPROVAL OF MARCH 7, 2024 MEETING MINUTES

Mr. Housh made a motion to approve the minutes from the March 7, 2024 Board meeting. Ms. Byrge seconded the motion. The motion passed unanimously.

## III. PUBLIC COMMENT PERIOD ON ACTION ITEMS

None

## IV. RPC (REGIONAL PLANNING COMMISSION) ACTION ITEMS

## A. Resolution 24-018: Approving the SFY 2025 Budget and Work Program

Mr. Lucas presented the Final SFY 2025 Budget and Work Program, providing a comprehensive overview of its layout and explaining the different funding sources by each work element. He discussed Schedules A-G, giving a brief summary of each table. Mr. Lucas highlighted several changes, including the addition of two new grants: the Climate Pollution Reduction Grant (CPRG) and the Safe Streets for All Grant (SS4A). He also mentioned new staffing changes, such as the creation of two new positions: the Agency Operations Technician and the Accounting Technician position. Opening the floor for questions, Mr. Lucas discussed the revenue generated from member dues and referred to Schedule E in the packet. He also answered questions related to the SS4A grant and stated that staff are in the process of finalizing the grant agreement and more information will be provided in the coming months.

Mr. Bruns made a motion to approve the SFY 2025 Budget and Work Program. Ms. Wallace seconded the motion. The motion passed unanimously.

## B. Resolution 24-012: Approving the Final Draft Public Participation Update

Ms. Dent provided an update on MVRPC's Public Participation Policy. She explained that every four years MVRPC reviews and updates the Public Participation Policy. The policy is designed to secure active and representative involvement from all segments of the community in planning and decision-making about regional projects, investments, policies and other planning issues. She then explained the following updates to the policy:

- Update to the MVRPC Major Activities to reflect current programs and plans
- Legislative updates regarding the Infrastructure Investment and Jobs Act (IIJA)
- Clarification and more information for those requesting accommodations
- Updated text regarding public involvement activities for purposes of the National Environmental Policy Act (NEPA).
- RTPO Addition to the Policy

Ms. Dent then explained MVRPC's core commitments throughout the Policy, the Public Participation Standards, and the Outreach Tools and Techniques. Lastly, Ms. Dent shared information about the Public Participation meeting for the Policy update and the public

comments. She stated that the public comment period closed on April 8, 2024 and now comments were received. Ms. Dent then stated that staff, members of the Regional Transportation Steering Committee, and members of the Technical Advisory Committee recommend adoption of MVRPC's updated Public Participation Policy.

Mr. Stroud made a motion to approve the updates to the Final Public Participation Policy. Mr. Moeller seconded the motion. The motion passed unanimously.

## C. Resolution 24-014: Approving the 2024 Age-Friendly Community Responsive Grants

Ms. King announced the two MVRPC member organizations that have applied to receive an Age-Friendly Community Responsive Grant from the Del Mar Health-Dayton Fund at The Dayton Foundation. She stated that the Age-Friendly Community Responsive Grants is focused on developing action plans and moving towards implementation. She then outlined the following project proposals:

- 1. The Village of Yellow Springs has requested \$2,375 to develop a website and a monthly column in the Yellow Springs News to highlight their accomplishments, describe their partnerships, share information and resources form other Age-Friendly Communities, and provide a place for communication.
- 2. The City of Huber Heights has requested \$10,000 to award 50 full scholarships and 50 partial scholarships for their Strength and Longevity Scholarship program for Senior Center members who are not eligible for Silver Sneakers and negotiated a discount rate with YMCA of \$348.24 per year.

Ms. King stated that staff and the Institute Steering Committee recommend approval to fund both proposals for the 2024 Age-Friendly Community Responsive Grants. She then opened the floor for questions. Mr. Housh and Ms. Byrge provided more information on the grant proposals for each of their communities, and thanked MVRPC and the Institute Steering Committee for their consideration.

Mr. Bruns made a motion to approve funding both proposals for the 2024 Age-Friendly Community Responsive Grants. Mr. Holmes seconded the motion. The motion passed unanimously.

## V. MPO (METROPOLITAN PLANNING ORGANIZATION) ACTION ITEMS

## A. Resolution 24-013: Recommended Adoption of Amendment #7 to MVRPC's SFY2024-SFY2027 Transportation Improvement Program

Mr. Arnold referred to the seventh amendment to the SFY 2024-2027 TIP and the numerous project changes made by MVRPC and ODOT. He reviewed key project details for all local jurisdiction projects and tables by county. He paused for any questions about the statewide line item project tables or any projects. Afterwards, Mr. Arnold noted staff and the Technical Advisory Committee recommend adopting Amendment #7 to the SFY 2024-SFY 2027 Transportation Improvement Program.

Mr. Ruzinsky made a motion to adopt Amendment #7 to the SFY 2024-SFY 2027 Transportation Improvement Program. Mr. Housh seconded the motion. The motion passed unanimously.

## VI. INFORMATION ITEMS

## A. TRAC Solicitation Update for Considering Major New Capacity Projects

Mr. Daniel provided an update regarding the 2024 TRAC project solicitation, and stated that the solicitation will begin May 1, 2024 and applications are due by May 31, 2024. MVRPC will work in coordination with ODOT to acknowledge and review all TRAC applications within the MPO region for the current solicitation cycle. Lastly, Mr. Daniel shared the following link for members to learn more about MVRPC's Project Evaluation System (PES) criteria.

## B. Disaster Recovery Recap & Resiliency Planning

Ms. Baxter provided a recap of the progress of the Disaster Recovery work related to the 2019 Memorial Day Tornadoes. She stated that they reached almost 96% property recovery rate, planted over 700 trees in 13 jurisdictions and 2 community parks and granted over \$600,000 in community restoration projects. She then explained that the Disaster Recovery Leadership Board dissolved in 2023 because the mission was accomplished. Ms. Baxter then discussed the Region's shift from Disaster Recovery to Resiliency and provided the Miami Valley Region's definition of Resiliency: *"Positioning all the community with the ability to adapt to changing conditions, identify future natural and human-related disaster threats and hazards, and withstand, rapidly recover, and improve from disruption due to future emergencies."* 

Ms. King provided information on upcoming projects such as the Interactive Resiliency Guidebook, Toolkit & Institute Assessment, a comprehensive economic development planning within two of the most distressed communities impacted by tornadoes, and a local recovery story. Ms. King then opened the floor for questions and discussed weather preparedness community message for the Region, and the Regional Community Organization Active in Disaster (COAD) helping small communities who were recently impacted by severe weather.

## C. Miami Conservancy District – Readjustment of Flood Protection Benefits

Ms. Lodor provided information regarding MCD's readjustment of flood protection benefits (<u>please click here to see the presentation slides</u>). She first explained MCD's jurisdiction and the integrated system of 5 dry dams and 55 miles of levees. Next, she discussed the unit assessment and explained what it pays for, and the parcels that are affected. Lastly, she provided the schedule of next steps.

## VII. EXECUTIVE DIRECTOR'S REPORT

## A. Executive Director's Update

Mr. Martin reviewed the May ED's Update:

- 2024 Annual Spring Dinner Award recipients
- 2023 STP, TA and CR Funded Projects
- National Air Quality Awareness Week
- Planning Tools Available with New Resources

## VIII. ADJOURNMENT

Chairperson Lommatzsch adjourned the meeting at 10:30 a.m.

Brian O. Martin, AICP Executive Director **Debborah Wallace** First-Vice Chairperson

Date:



10 North Ludlow St., Suite 700 Dayton, Ohio 45402

## MEMORANDUM

To: RTPO Steering Committee, Board of Directors

From: MVRPC Staff

Date: May 7, 2024

**Subject**: Adoption of the 2050 Regional Transportation Plan and Summary of Public Participation Meeting (March 25-27, 2024)

## Public Participation Efforts

As part of the development of the 2050 Regional Transportation Plan (RTP) and following a two-year process of working with local jurisdictions, the Ohio Department of Transportation, and other interested parties to understand the transportation needs for the Darke-Preble-Shelby County Region, MVRPC held four public participation meetings to present the results of the Transportation Plan and solicit public input. One meeting was held in each of the three RTP counties and one virtual public participation meeting was held via Zoom. The dates and times for the public participation meetings were as follows:

- Monday, March 25, 2024 at the Darke Rural Electric Facility (Darke County) 5 p.m. – 6 p.m.
- Tuesday, March 26, 2024 on Zoom 12 p.m. – 1 p.m.
- Tuesday, March 26, 2024 at the Shelby County Agricultural Center (Shelby County) 5 p.m. – 6 p.m.
- Wednesday, March 27, 2024 at the Preble County Fairgrounds Expansion Building (Preble County)
   5 p.m. – 6 p.m.

Outlined below is a recap of public outreach efforts to promote the meetings:

- Printed public notices in a weekly newspaper published in each individual county. This included *The Early Bird* in Darke County, *The Register-Herald* in Preble County, and *Sidney Daily News* in Shelby County.
- Purchased 30-second radio ads on WHIO, WMMX, WTGR, WEDI, and Alpha Media Digital (177 ads).
- Sent targeted audio streaming ads in Darke, Preble, and Shelby counties with a companion banner (18,750 impressions).
- Submitting press releases to all local newspapers, television and radio stations approximately 24 media companies.
- Sent emails and letters to Steering Committee members and the public participation contact list.



10 North Ludlow St., Suite 700 Dayton, Ohio 45402

- Distributed letters and promotional posters to all public libraries in Darke, Preble, and Shelby counties in English and Spanish.
- Sent posters and corresponding letters in English and Spanish to organizations/businesses that have contact with Environmental Justice, LEP, and other vulnerable populations.
- Published a press release on MVRPC's website.
- Wrote posts on Facebook, LinkedIn, and X (formerly Twitter), including boosted posts on Facebook and Instagram.
- Published information on the RTP, projects, and a comment card at rtpo.mvrpc.org.
- Distributed English and Spanish Posters to Steering Committee members.

A total of 25 people attended the meetings (8 attended the Darke County meeting, 5 attended the Zoom meeting, 6 attended the meeting in Shelby County, and 6 attended the meeting in Preble County). MVRPC staff members were present to answer their questions, review the list of draft transportation projects and strategies, and accept comments/input regarding transportation issues.

Participants were encouraged to give their comments on the final draft 2050 RTP at one of the meetings or via the online comment tools. The following are comments and input received at the meetings and through the online comment tools.

## ROADWAY/SAFETY

- Widen I-75 to three lanes (in Shelby County).
- Intersection of US 127 at Childrens Home-Bradford Road in Darke County. Darke County meeting attendees recommended targeting this intersection for safety improvements as several crashes have occurred there.
- Roundabout of US 36 and US 121 in Darke County. Concern was expressed for truck traffic at this roundabout. Residents stated the roundabout tends to be backed up at least once a week due to large truck drivers not knowing they can use the inside apron of the roundabout when turning.

## **BIKEWAY/PEDESTRIAN**

- Recreational trail connectivity is essential.
- My husband and I recently purchased new bicycles and one of our first stops was the Canal Feeder Trail in Sidney. What a fantastic local asset! We are looking forward to the extension under I-75, but would love to see the trail connect to Piqua.
- We have several friends who use the Piqua trail frequently and it would be fantastic to meet up with them using the trail. Some of them have started in Piqua and biked all the way to Hamilton County!
- Extension of the trail to Sidney would be an added benefit for local tourism beyond the region.
- General recommendation was made for an extended shared-use path to and from the



10 North Ludlow St., Suite 700 Dayton, Ohio 45402

Darke County local schools so that kids would not have to rely on vehicles to get to and from their schools.

- General recommendation for more shared-use paths to be made across Darke County.
- Discussion on the status of the ownership of the former railroad corridor between Greenville and Arcanum.

## MISCELLANEOUS COMMENTS

- Lockington Area in Shelby County. Some attendees of the Shelby County meeting thought the population in the poverty map seemed inaccurate near the Lockington area.
- One citizen expressed concern about the transit system in Preble County expanding.

#### 2050 Regional Transportation Plan

MVRPC staff has worked on the data collection, analysis, and program development necessary to create a Regional Transportation Plan that meets State planning recommendations and reflects Regional priorities.

The new plan titled the 2050 Long Range Transportation Plan, follows the guidance established under the State of Ohio's Regional Transportation Planning Organization program and public outreach efforts were incorporated into the development process by using various tools and methods designed to engage the general public and special interest groups.

The Regional Transportation Plan multimodal projects and strategies, which form the basis for the 2050 RTP, are attached. The 2050 RTP plan meets State planning recommendations and is fiscally constrained. The complete RTP report is available at rtpo.mvrpc.org.

A resolution to adopt the June 2024 - 2050 Regional Transportation Plan is attached and staff recommends its adoption.

Attachments:

- 1. 2024-2050 Regional Transportation Plan Project List
- 2. 2024-2050 Regional Transportation Plan Project Map
- 3. 2024-2050 Regional Transportation Plan Map on Public Transit Systems and Service Areas
- 4. Resolution Adopting the 2050 Regional Transportation Plan



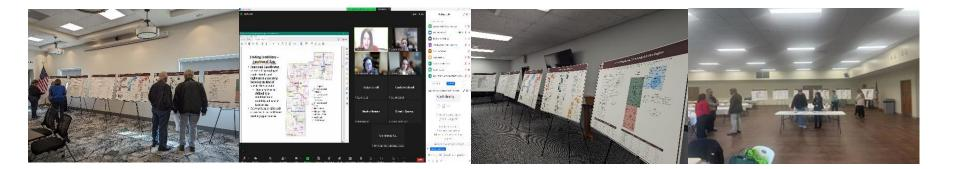
# Regional Planning Commission

## Adoption of the Regional Transportation Plan for Darke, Preble, and Shelby Counties





## **Public Input and Comments**



## **Roadway/Safety**

- Widen I-75 to three lanes (in Shelby County).
- Intersection of US 127 at Childrens Home-Bradford Road in Darke County. Darke County meeting attendees recommended targeting this intersection for safety improvements as several crashes have occurred there.
- Roundabout of US 36 and US 121 in Darke County. Concern was expressed for truck traffic at this roundabout. Residents stated the roundabout tends to be backed up at least once a week due to large truck drivers not knowing they can use the inside apron of the roundabout when turning.



## **Bikeway/Pedestrian**

- Recreational trail connectivity is essential.
- My husband and I recently purchased new bicycles and one of our first stops was the Canal Feeder Trail in Sidney. What a fantastic local asset! We are looking forward to the extension under I-75, but would love to see the trail connect to Piqua.
- We have several friends who use the Piqua trail frequently and it would be fantastic to meet up with them using the trail. Some of them have started in Piqua and biked all the way to Hamilton County!
- Extension of the trail to Sidney would be an added benefit for local tourism beyond the region.



## **Bikeway/Pedestrian**

- General recommendation was made for an extended shared-use path to and from the Darke County local schools so that kids would not have to rely on vehicles to get to and from their schools.
- General recommendation for more shared-use paths to be made across Darke County.
- Discussion on the status of the ownership of the former railroad corridor between Greenville and Arcanum.



## **Other Topics**

- Lockington Area in Shelby County. Some attendees of the Shelby County meeting thought the population in the poverty map seemed inaccurate near the Lockington area.
- One citizen expressed concern about the transit system in Preble County expanding.



## rtpo.mvrpc.org

## **DARKE - PREBLE - SHELBY**

# 2050 REGIONAL TRANSPORTATION PLAN







#### 2050 REGIONAL TRANSPORTATION PLAN

The 2050 Regional Transportation Plan (RTP) for the Darke-Preble-Shelby Region was adopted by the MVRPC Board of Directors on **June 6, 2024** (expected) The 2050 RTP is a 20-year multimodal transportation plan with a base year of 2020 and a planning horizon year of 2050.

The Darke, Preble, and Shelby counties' Regional Transportation Plan strives to improve the multimodal transportation system in a manner that supports enhanced accessibility and mobility for all people and freight resulting in a higher quality of life for its residents and economic development opportunities for the Region.

The 2050 RTP lists roadway, transit, bikeway/pedestrian, and transportation alternative projects that reflect the region's shared values from various stakeholders in the region, including local elected officials, planners, engineers, business community, special interest groups, and the general public. The Plan also reflects current and projected land use patterns, regional demographics, and economic, environmental, and traffic patterns.

The 2050 RTP complete report, project list and map, and transit service area map can be downloaded in full, linked below:

2050 RTP - Complete Report

2050 RTP — <u>Project List</u>

2050 RTP - Project Map

2050 RTP - Transit Service Area Map

2050 RTP - Public Participation Summary

Following the adoption of the initial RTP, amendments to the RTP may occur as part of a comprehensive update (every 5 years) or annually in conjunction with STIP updates. A comprehensive Plan update requires a full public participation cycle while a minor annual update only requires approval by the RTPOSC and Policy Board.



## **Next Steps**

- Adoption by RTPO Members of the Board of Directors
- Submission to ODOT (June 6<sup>th</sup>, 2024)
- Official RTPO Designation by the Governor (SFY 2025?)





# Regional Planning Commission

## rtpo.mvrpc.org

Ana Ramirez

aramirez@mvrpc.org

**Elle Benefiel** 

ebenefiel@mvrpc.org

Hannah Wilson <u>hwilson@mvrpc.org</u>

	Roadway and Active Transportation Projects										
County	RTP No.	Sponsor	Project Name	Project Description	STIP	Timeframe	Cost	YOE Cost			
Darke	1	Darke County	DAR-CR 380- 00.68	Meeker Road over Bridge Creek-Bridge replacement.	Y	2024-2030	\$0.47	\$0.47			
Darke	2	ODOT D7	DAR-US 127- 30.53	US 127 over Mile Creek-Bridge deck replacement.	Y	2024-2030	\$0.92	\$0.92			
Darke	3	ODOT D7	DAR/MIA-US 36/SR 721- 22.56	Intersection of US 36 and SR 721- Construct safety improvements with consideration of a roundabout.	Y	2024-2030	\$2.75	\$2.75			
Darke	4	Versailles	DAR-New Truck Route	Construct 5,600' of new roadway connecting SR 47 to Reed Road and 1,300 feet of new roadway connecting West Street to Industrial Way. Then, improve 2,700 feet of existing roadway.	N	2031-2040	\$15.72	\$20.97			
Darke	5	Darke County	DAR-SR 49/Arcanum Bears Mill Rd- Intersection	Intersection of SR 49 and Arcanum Bears Mill-Perform traffic safety study to design and implement upgrade to intersection—including possible installation of a roundabout.	N	2024-2030	\$0.02	\$0.02			
Darke	6	Darke County	DAR-SR 705/SR 716- Intersection	Intersection of SR 705 and SR 716-Study of traffic at the intersection and feasibility of implementing a flashing or stop light installation.	N	2024-2030	\$0.02	\$0.02			
Darke	7	City of Greenville	DAR-Russ Rd/Kitchen Aid Way- Intersection	Intersection of Kitchen Aid Way and Russ Road-A study to determine if the intersection warrants a right turn lane due to increased traffic.	N	2024-2030	\$0.02	\$0.02			
Darke	8	Darke County	DAR-North Ohio St-Road Diet	North Ohio Street-Implement a road diet by adding sidewalks with lighting, and placing Bike Trail and/or Share the Road signs for increased active transportation safety.	N	2024-2030	\$1.25	\$1.44			
Darke	9	City of Greenville	DAR-SR 571- Study	Westbound SR 571 by Greenville Industrial Park-Study to determine if road widening and a potential new turn lane for westbound traffic near the Greenville Industrial Park is warranted.	N	2024-2030	\$0.02	\$0.02			
Darke	10	ODOT D7	DAR-Sweitzer St-15.08	Sweitzer Road-Full street reconstruction of Sweitzer Street between Eidson Road and Birt Street (approx. 2,700 feet), including a road diet that will reduce the roadway to two 12-foot lanes with a 12- foot left-turn-only lane. An 8-foot curb- attached walk, with ADA compliant curb ramps, will be installed on each side of the roadway. Project also includes the installation of 6-foot walk along the west side of Sweitzer Street from 900 feet south of Eidson Road to Eidson Road.	NF	2024-2030	\$6.80	\$6.80			

## **Roadway and Active Transportation Projects**



County	RTP No.	Sponsor	Project Name	Project Description	STIP	Timeframe	Cost	YOE Cost
Darke	D1	Darke County Park District	DAR-Greenville to Arcanum- 7.21	This is project D1 on the Regional Bikeway Vision plan. It is a shared-use path from Greenville to Arcanum that would utilize existing abandoned rail line. It would continue the current bikeways in Darke County to connect Greenville's trail (Tecumseh Trail, Ohio- IN Trail) to the Village of Arcanum.	N	2031-2040	\$5.38	\$7.18
Preble	301	ODOT D8	PRE-Israel Twp-Safety Signs	Israel Township in Preble County-Safety sign grant to combat run off the road and intersection crashes.	Y	2024-2030	\$0.05	\$0.05
Preble	302	ODOT D8	PRE-SR 121- 02.07	SR 121 over East Fork of Whitewater Creek just north of New Paris-Bridge superstructure replacement.	Y	2024-2030	\$2.26	\$2.26
Preble	303	ODOT D8	PRE-SR 726- 02.74	SR 726 over Bantas Fork-Repair abutment and replace superstructure of bridge.	Y	2024-2030	\$1.79	\$1.79
Preble	304	ODOT D8	PRE-I-70-08.72	Monroe Central Rd. over I-70- Rehabilitate bridge by replacing the concrete deck.	Y	2024-2030	\$4.37	\$4.37
Preble	305	Preble County	PRE-Concord Fairhaven Rd- 00.65	Concord-Fairhaven Road over Four Mile Creek-Bridge replacement.	Y	2024-2030	\$1.14	\$1.14
Preble	306	Eaton	PRE-North Maple St-00.60	North Maple Street from Mechanic Street to Lexington Road-Widen the roadway to provide on-street parking, reconstruct pavement, add curb and gutter, and storm sewer.	Y	2024-2030	\$2.23	\$2.23
Preble	307	ODOT D8	PRE-US 127- 15.44	US 127 over Rocky Run-Bridge replacement.	YP	2024-2030	\$1.99	\$1.99
Preble	308	ODOT D8	PRE-SR 726- 08.62	SR 726 over Price Creek-Bridge replacement.	YP	2024-2030	\$1.35	\$1.35
Preble	309A	ODOT D8	PRE-I-70-00.00	I-70 from the Indiana/Ohio border to US 127-Full depth pavement removal and replacement. Widening of I-70 from Indiana State Line to US 127 from 4 to 6 lanes.	YP	2024-2030	\$132.87	\$132.87
Preble	309B	ODOT D8	PRE-I-70-10.01	I-70 from US 127 to US 503-Widening of I-70 from 4 to 6 lanes.	N	2031-2040	\$120.00	\$160.08
Preble	309C	ODOT D8	PRE/MOT-I-70- 14.25	I-70 from SR 503 in Preble County to Upper-Lewisburg Salem Road in Montgomery County-Widening of I-70 from 4 to 6 lanes.	N	2031-2040	\$110.00	\$146.74
Preble	310	ODOT D8	PRE-SR 725- 13.60	SR 725 from Quaker Trace Road to Brubaker Road-Improve roadway by moving ditch line on south side of SR 725, extending culverts, removing guardrail, etc.	Y	2024-2030	\$1.25	\$1.25
Preble	311	Preble County	PRE-Pleasant Valley Rd- 04.55	Pleasant Valley Road approximately 2,450' south of SR 725-Replacement of bridge superstructure.	Y	2024-2030	\$0.22	\$0.22



County	RTP No.	Sponsor	Project Name	Project Description	STIP	Timeframe	Cost	YOE Cost
Preble	312	Eaton	PRE-North Maple St-00.99	North Maple Street from East High Street to Mechanic Street-Reconstruction including replacement of curb, storm sewer system, and sidewalks.	Y	2024-2030	\$2.89	\$2.89
Preble	313	ODOT D8	PRE-SR 122- 24.36	SR 122 over Elk Creek-Bridge replacement.	YP	2024-2030	\$3.64	\$3.64
Preble	314	Preble County Development Partnership	PRE-I-70- Industrial Park	Orphans Road at US 127-Turn lane, lane widening and intersection improvements in preparation for industrial development.	N	2031-2040	\$6.42	\$8.57
Preble	315	Village of Lewisburg	PRE-Main St/Apple Valley Dr- Reconstruction	Main Street from Commerce St to Apple Valley Dr and Esther Dr-Includes pavement planing of 3" with replacement of the asphalt with 1-1/2" intermediate course and 1-1/2" surface course.	N	2024-2030	\$1.00	\$1.15
Preble	P1A	ODOT D8	PRE-US 40- 01.10-P1	US 40 from SR 320 to Preble County Line Road-Develop a planning level cost estimate for the design and construction of a multi-use path.	N	2024-2030	\$0.04	\$0.05
Preble	P1B	ODOT D8	PRE-US 40- 01.10-P2	Along US 40 from SR 320 to Preble County Line Road- Construct a multi-use path	N	2031-2040	\$20.00	\$26.68
Shelby	601	ODOT D7	SHE-SR 47- 03.97	SR 47 over Loramie Creek-Replace the bridge deck. Paint steel superstructure and seal all concrete surfaces.	Y	2024-2030	\$2.37	\$2.37
Shelby	602	Shelby County	SHE-SR 49- 03.59	South Kuther Road approximately 400' south of Wright Road-Bridge replacement.	Y	2024-2030	\$5.19	\$5.19
Shelby	603	Sidney	SHE-Spruce Ave-00.64	Spruce Avenue over the CSX railroad south of Lincoln Street-Replace deficient bridge and increase vertical clearance over the railroad.	Y	2024-2030	\$2.56	\$2.56
Shelby	604	ODOT D7	SHE-I-75-06.14	I-75 over Campbell Road in Sidney- Remove and replace the mainline superstructure.	Y	2024-2030	\$5.35	\$5.35
Shelby	605	Sidney	SHE-CR 41- 03.04	Canal east of Tawawa Lake-Renovate the Pratt truss and pin-connected bowstring bridge and relocate from its current location to Sidney's Tawawa Park.	Y	2024-2030	\$1.04	\$1.04
Shelby	606	ODOT D7	SHE-I-75-06.25	I-75 over railroad spur just north of Campbell Road in Sidney-Remove and replace the mainline bridge, including profile adjustments to increase the vertical clearance.	ΥP	2024-2030	\$6.22	\$6.22
Shelby	607	ODOT D7	SHE-I-75-05.67	I-75 approximately 2,000' north of Fair Road in Sidney-Remove and replace the mainline structure over the CSX railroad, including profile adjustments to increase the vertical clearance.	NF	2024-2030	\$8.29	\$8.29



MVRPC – 2050 Regional Transportation Plan

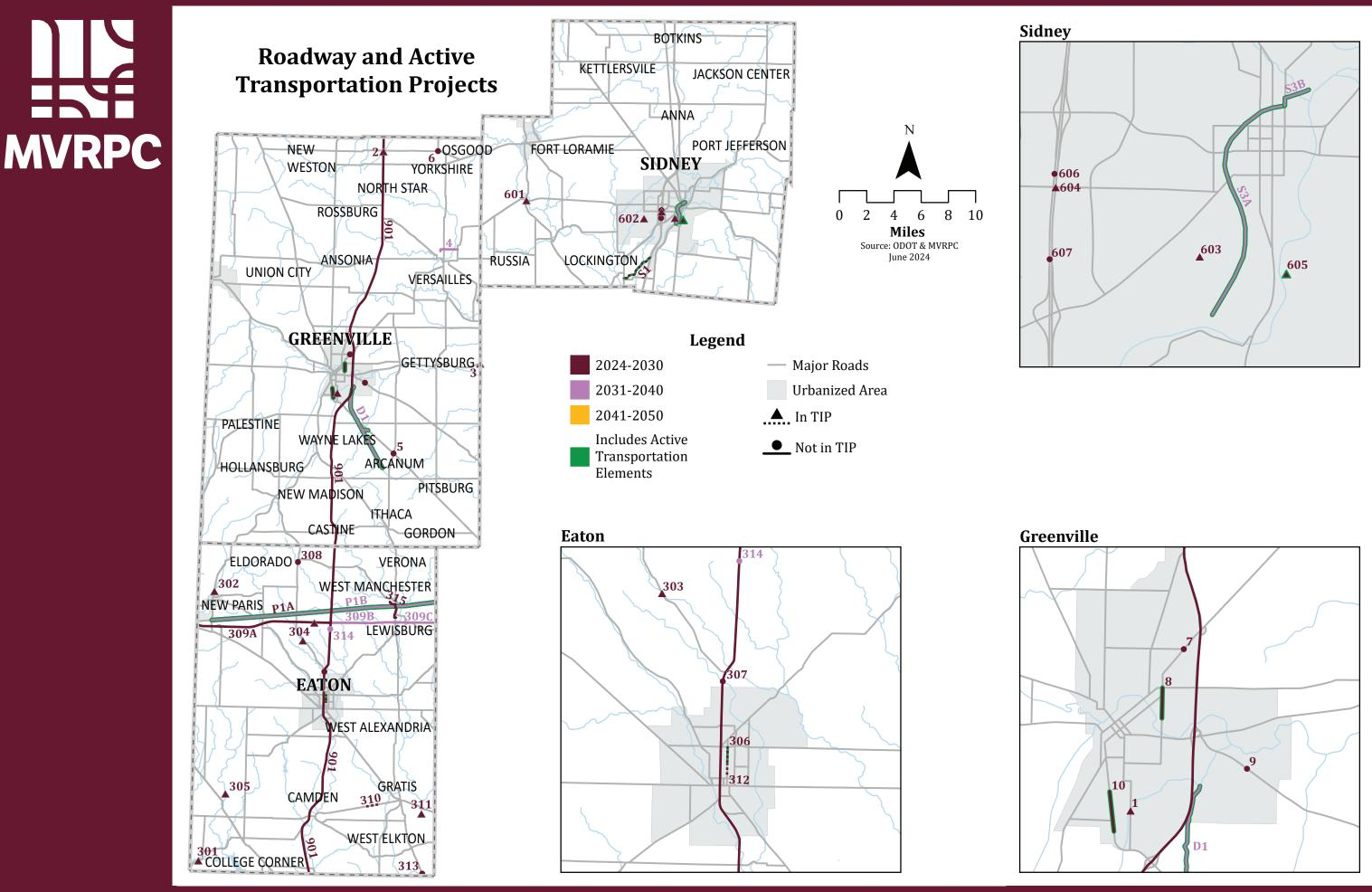
County	RTP No.	Sponsor	Project Name	Project Description	STIP	Timeframe	Cost	YOE Cost
Shelby	S1	Shelby County	SHE-Kuther Rd- SUP	Kuther Road following the Sidney Feeder Canal to the Village of Lockington- Construct multi-use recreation trail.	Y	2024-2030	\$5.02	\$5.02
Shelby	S3A	City of Sidney	SHE-Canal Feeder Trail	Canal Feeder Trail to vacant railroad hub via abandoned CSX rail trails-The Canal Feeder Trail Extension will utilize Miami- Erie Canal land, along with CSX Railroad spurs that are no longer in use, to provide a connection into the city from the Great Miami River Recreational Trail. It will link to a vacant railroad depot and create a "hub" for the connection to the East/West Connector, with a future option of connecting to the northern areas of the city.	N	2031-2040	\$4.10	\$5.47
Shelby	S3B	City of Sidney	SHE-Lake St- Connector	The East/West Connector will tie into an existing walkway from the west side of Sidney that will then pass near the city center, and on to Custenborder Fields and Tawawa Park. The cost estimate for the east-west connection from the Highland Ave., 10' walkway to the Stolle Bridge, over the Great Miami River and into Custenborder Fields and Tawawa Park is \$900,000.00. This .9-mile trail will connect the western neighborhoods of Sidney to the residents living on the east side of the city and into the 226-acre Tawawa Park.	N	2031-2040	\$0.90	\$1.20
Regional	901	Region	Regional-US 127-Widening	Length of US 127 in Darke and Preble Counties - Study to assess the feasibility of widening US 127 from 2 to 4 lanes. US 127 is currently an alternate truck route to access I-70 in Preble County.	N	2024-2030	\$0.30	\$0.35
				Tota	al Cost	(in Millions)	\$488.22	\$582.99



The Roadway and Active Transportation Projects Table includes the following information about each project:

- County the project is primarily located in.
- **RTP No.** Refers to the ID used by MVRPC to quickly identify a given project.
- **Sponsor** Primary sponsor of a project.
- Project Name
- **Project Description** A summary of the project limits and scope of work.
- STIP value
  - $\circ$  Y = Yes = Fully Funded in SFY 2024-2027.
  - YP = Yes Partially = Partially funded in STIP but some phases of the project are beyond SFY 2027.
  - NF = Not in STIP, but Funded = Committed project with local funds or federal funds outside of the STIP years.
  - $\circ$  N = Not in the STIP = Not included in the STIP and not funded.
- **Timeframe**—The estimated timeframe for project implementation.
- Cost in 2023 million dollars



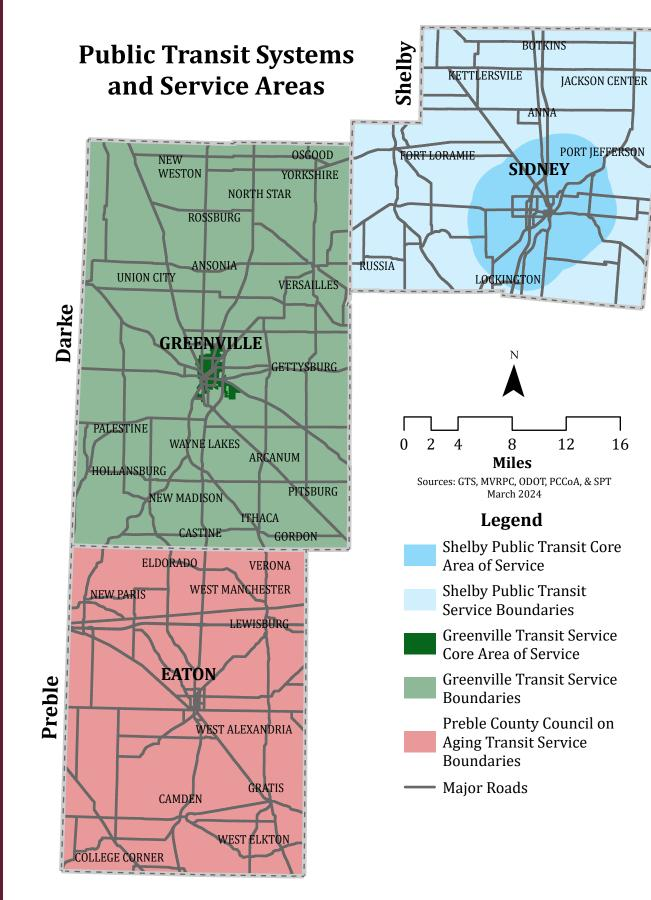


Miami Valley Regional Planning Commission

· 10 N. Ludlow Street, Suite 700, Dayton, OH 45402 · ph: 937-223-6323 · www.mvrpc.org



## **Transit Service Areas and Project Costs**



## **Estimated Transit Costs**

		LJ	umateu	111111510	CUSUS		
	Agency	Major Project	Annual Cost /Revenue	Short-Term Plan (SFY 2024- 2030)	Intermediate- Term Plan (SFY 2031- 2040)	Long-Term Plan (SFY 2041- 2050)	Full Plan (SFY 2024- 2050)
				Cost	ts		
	Greenville Transit System	Capital Vehicle Replacement (9 vehicles)	\$40,000	\$280,000	\$400,000	\$400,000	\$1,080,000
		Operating/ Maintenance	\$1,000,000	\$7,000,000	\$10,000,000	\$10,000,000	\$27,000,000
		Total (2023 dollars)	\$1,040,000	\$7,280,000	\$10,400,000	\$10,400,000	\$28,080,000
		Total (YOE dollars)	_	\$8,019,614	\$13,873,208	\$17,415,392	\$39,308,214
		Capital Vehicle Replacement (18 vehicles)	\$80,000	\$560,000	\$800,000	\$800,000	\$2,160,000
Costs	Shelby Transit	Operating/ Maintenance	\$900,000	\$6,300,000	\$9,000,000	\$9,000,000	\$24,300,000
	System	Total (2023 dollars)	\$980,000	\$6,860,000	\$9,800,000	\$9,800,000	\$26,460,000
		Total (YOE dollars)	_	\$7,556,944	\$13,072,831	\$16,410,657	\$37,040,432
	Duckle	Capital Vehicle Replacement (9 vehicles)	\$28,333	\$198,333	\$283,333	\$283,333	\$765,000
	Preble Transit System	Operating/ Maintenance	\$700,000	\$4,900,000	\$7,000,000	\$7,000,000	\$18,900,000
	(PCCoA)	Total (2023 dollars)	\$728,333	\$5,098,333	\$7,283,333	\$7,283,333	\$19,665,000
		Total (YOE dollars)	_	\$5,616,300	\$9,715,692	\$12,196,356	\$27,528,348
	Regional	Regional Total (2023 Dollars)	\$2,748,333	\$19,238,333	\$27,483,333	\$27,483,333	\$74,205,000
	Total Cost	Regional Total (YoE Dollars)	_	\$21,192,858	\$36,661,732	\$46,022,405	\$103,876,995



10 North Ludlow St., Suite 700 Dayton, Ohio 45402

## RESOLUTION 24-019 ADOPTING THE 2050 REGIONAL TRANSPORTATION PLAN

**WHEREAS**, the Miami Valley Regional Planning Commission working with the rural members in Darke, Preble, and Shelby counties has been participating in the Regional Transportation Planning Organization (RTPO) Pilot Program in coordination with the Ohio Department of Transportation; and

**WHEREAS**, one of the goals of the RTPO Pilot Program is to develop a multi-modal Regional Transportation Plan; and

**WHEREAS**, the Region's initial Steering Committee provided direction for the development of the Regional Transportation Plan; and

**WHEREAS**, the Regional Transportation Plan is the result of a coordinated effort that reflects State requirements and Regional priorities; and

**WHEREAS**, the Regional Transportation Plan includes multimodal strategies and projects and is in reasonable fiscal constraint; and

**WHEREAS**, the draft Regional Transportation Plan was made available for public comment using a variety of public participation techniques consistent with MVPRC's Public Participation Policy; and

**WHEREAS**, the Regional Transportation Plan is consistent with the current SFY2024-2027 State Transportation Improvement Program (STIP).

**NOW, THEREFORE, BE IT RESOLVED,** that the Miami Valley Regional Planning Commission Board of Directors members in Darke, Preble, and Shelby counties hereby adopt the 2050 Regional Transportation Plan.

BY ACTION OF THE Miami Valley Regional Planning Commission's Board of Directors.

Brian O. Martin, AICP Executive Director Larry Holmes, Third Vice-Chairperson Board of Directors of the Miami Valley Regional Planning Commission

Date

**Sara Lommatzsch, Chairperson** Board of Directors of the Miami Valley Regional Planning Commission



10 North Ludlow St., Suite 700 Dayton, Ohio 45402

## MEMORANDUM

To: Board of Directors

From: MVRPC Staff

Date: May 24, 2024

Subject: Endorsement of District 8 – PRE I-70 Widening Project TRAC Application

At the May 15<sup>th</sup> RTPO Steering Committee meeting, District 8 gave an update on the status of the I-70 widening project in Preble County. The project is currently under design and District 8 is applying for TRAC construction funds to implement the widening project in SFY 2028 with the potential to advance the project to SFY 2026 if funds become available.

When completed, the proposed project will improve pavement conditions, significantly reduce congestion, and improve freight operations on this stretch of the I-70 corridor. Further, the Miami Valley is home to a large manufacturing base and a growing logistics industry. Both are heavily dependent on the efficient movement of goods and would benefit from the implementation of this project.

The RTPO Steering Committee and MVRPC staff recommend your endorsement of this important project. Upon your approval, the attached letter of support will be forwarded to ODOT Director Marchbanks and other TRAC members for their consideration.

Attachment:

1. District 8 – PRE I-70 Widening Project TRAC Application Endorsement Letter



t: 937.223.6323 f: 937.223.9750 TTY/TDD: 800.750.0750 mvrpc.org

10 North Ludlow St., Suite 700 Dayton, Ohio 45402

June 6, 2024

Dr. Jack Marchbanks, Director and TRAC Members Ohio Department of Transportation 1980 W. Broad Street Columbus, OH 43223

Re: District 8 – PRE I-70 Widening Project Endorsement for TRAC Application

Dear Director Marchbanks and TRAC Members,

The Miami Valley Regional Planning Commission has been participating in ODOT's Regional Transportation Planning Organization pilot program to create the first Regional Transportation Plan for Darke, Preble, and Shelby Counties. At its June 6<sup>th</sup>, 2024 meeting, the MVRPC Board of Directors for the RTPO endorsed District 8's TRAC application for the construction phase of the I-70 Widening Project in western Preble County.

When completed, the proposed project will improve pavement conditions, significantly reduce congestion, and improve freight operations on this stretch of the I-70 corridor. Further, the Miami Valley is home to a large manufacturing base and a growing logistics industry. Both are heavily dependent on the efficient movement of goods and would benefit from the implementation of this project. For the stated reasons, the RTPO Members of the Board of Directors feel that the I-70 widening project is a strong candidate for the Transportation Review Advisory Council's consideration.

If you have any questions or required further information, please contact Ana Ramirez at <u>aramirez@mvrpc.org</u> or (937) 223-6323.

Sincerely,

Brian O. Martin

Brian O. Martin, AICP Executive Director



t: 937.223.6323 f: 937.223.9750 TTY/TDD: 800.750.0750 mvrpc.org

10 North Ludlow St., Suite 700 Dayton, Ohio 45402

## MEMORANDUM

To: Technical Advisory Committee, Board of Directors

From: MVRPC Staff

**Date:** May 7, 2024

Subject: SFY2024-SFY2027 Transportation Improvement Program (TIP) Amendment #8

Over the last few months MVRPC and ODOT have made numerous modifications to the programming documents for various projects resulting in the need for an SFY2024-SFY2027 TIP amendment. The attached TIP Tables 4.1, 4.2, 4.3, 4.4 and 4.5 reflect the updated information for each specific project. Modifications to Statewide Line Item projects are shown on Table 4.6 and are provided for information only. A TIP terminology explanation chart of key abbreviations used in the highway/bikeway tables precedes Table 4.1. A resolution adopting the proposed TIP amendment is attached for your review and consideration. The MVRPC staff recommends your approval.

Attachments:

- (1) TIP Abbreviation Table
- (2) Amended MVRPC TIP tables: 4.1, 4.2, 4.3, 4.4 and 4.5
- (3) Statewide Line Item Project table 4.6 (For information only)
- (4) Resolution Adopting Amendments to the SFY2024-2027 TIP

## **EXPLANATION OF ABBREVIATIONS USED IN TABLES 4.1 – 4.8**

#### Project I.D. #

First Three Characters 000 = Unique Project Number Decimal Character = Subtype (as described below)	Federal Allocation of ODOT or County Engineer Association Controlled Funds	Typical <sup>=</sup> ed./Local Share
.1 = New Construction .2 = Reconstruction	BR -Bridge Replacement and Rehabilitation EAR -Federal Earmark, Specific Source Undetermined at this Time	80/20 Varies
.3 = Resurface	f-5307 -Urbanized Area Formula Grant	80/20
.4 = Safety Improvement	f-5310 -Enhanced Mobility of Seniors and Individuals with Disabilities	80/20
.5 = Bridge Replacement/Rehabilitation	f-5337 -State of Good Repair Program	80/20
.6 = Signal Improvement	f-5339 -Bus and Bus Facilities Formula Program	80/20
.7 = Bikeway/Pedestrian Improvement	HSIP -Highway Safety Improvement Program	90/10
.8 = Other Improvements	IM -Federal-Aid Interstate Maintenance (Resurfacing, Restoring, Rehabilitation)	
	NH -National Highway System	80/20
PID #	NHPP -National Highway Performance Program	80/20
ODOT "Project Identification Number"	OTH -Other	Varies
	SCR -State Carbon Reduction	80/20
Air Quality Status	SPR -Federal State Planning and Research	80/20
	SRTS -Safe Routes to School	100
Identifies projects which were included	STA -Surface Transportation Program (ODOT Transportation Alternatives Set-asi	
in the LRTP air quality conformity analysis	STD -Surface Transportation Program (ODOT Allocation)	80/20
Upper Row = Project is Exempt or was Analyzed	TRAC -Transportation Review Advisory Council	Varies
Lower Row = Build Year Scenario (2020, 2030 or 2040)	Federal Allocation of MVRPC Funds	ed./Local Share
Phase of Work	CMAQ -Congestion Mitigation and Air Quality	Varies
ENG -Environmental and Contract Plan Preparation	CR -Carbon Reduction	Varies
ROW -Right-of-Way Acquisition	STP -Surface Transportation Program	Varies
CON -Construction	TA -Surface Transportation Program (Transportation Alternatives Set-aside)	Varies
SPR -Federal State Planning and Research		
DBT -Debt Service	Other Funding Sources	Other/Local Share
LRTP Goal	CDBG -Community Development Block Grant	Varies
	LOCAL -Local Funds	0/100
G1 -Address regional transp. needs through improved planning	ODOD -Ohio Department of Development	Varies
G2-1 -Encourage a stronger multi-modal network in the Region	OPWC -Issue 2/LTIP	80/20
G2-2 -Maintain the regional transportation system	STATE -ODOT State Funds	0/100
G2-3 -Upgrade the regional transportation system	ELLIS -ODOT's Project Monitoring Database	
G2-4 -Incorporate regional land use strategies	ELLIS -ODOT's Project Monitoring Database SLI -Statewide Line Item	
G3 -Enhance attractiveness for future economic development G4 -Encourage pursuit of alternative fuels to reduce emissions	TELUS -MVRPC's Project Monitoring Database	

FUND CODES, DESCRIPTION AND TYPICAL FUNDING SPLIT



## Miami Valley Regional Planning Commission

#### Table 4.1 RECOMMENDED SFY 2024 - SFY 2027 TRANSPORTATION IMPROVEMENT PROGRAM (HIGHWAY, BIKEWAY AND OTHER PROJECTS)

#### **Greene County Projects**

COUNTY, ROUTE, SECTION:	GRE072-07.71			ODOT PID # 113	007 MVRPC #	2364.5 <b>PROJEC</b>	T SPONSOR: ODOT District-8
DESCRIPTION: SR 72 over Cae	sar Creek in Jamestown-E	Bridge replaceme	ent.				
COMMENTS : Increased State	PE funds in SFY2024 to r	eflect changes i	n Ellis.				
OTAL COST (000): \$4,140	LET TYPE: Tradition	al A.Q. :	Exempt	LRTP GOAL: G2-2			
PHASE	FUND	PRIOR	SFY2024	SFY2025	SFY2026	SFY2027	Future
ENG	STATE	\$53					
ENG	STD	\$113					
ENG	STATE	\$35					
ENG	STD	\$138					
ENG	STATE	\$380					
ENG	STATE	\$2					
ROW	STATE	\$44					· ] · · · · · · · · · · · · · · · · · ·
ENG	STATE		\$62				
ROW	STATE		\$2				
CON	STATE			\$662			
CON	STD			\$2,648			

COUNTY, ROUTE, SECTION: GRE03	36-04.02			ODOT PID # 119	980 MVRPC #	2793.4 <b>PROJEC</b>	CT SPONSOR: Greene County
intersection.		-			-		afety and capacity of the
COMMENTS : Decreased CMAQ and	Local PE funds in S	FY2024 and add	ed CMAQ and L	ocal PE funds in SFY2	027 to reflect chan	ges in Ellis.	
TOTAL COST (000): \$5,554 LE	T TYPE: Local-let	<b>A.Q.</b> : E	xempt	LRTP GOAL: G2-3			
PHASE	FUND	PRIOR	SFY2024	SFY2025	SFY2026	SFY2027	Future
ENG	CMAQ		\$398				
ENG	LOCAL		\$99				
ROW	LOCAL				\$100		
ENG	CMAQ					\$48	
ENG	LOCAL					\$12	
CON	CMAQ						\$1,699
CON	HSIP						\$2,218
CON	LOCAL						\$979

#### Table 4.1 RECOMMENDED SFY 2024 - SFY 2027 TRANSPORTATION IMPROVEMENT PROGRAM (HIGHWAY, BIKEWAY AND OTHER PROJECTS)

**Greene County Projects** 

DESCRIPTION:	Grange Hall Road from Shakertown Road, a 1	2 foot multiuse path a bad between Rockfiel	along the east s d Drive and SR	ide of Spring Hou 835. This project	use Park from Shakerto	the west side of Gr own Road to Rockfi new pedestrian bri	ange Hall Road betwo eld Drive, and an 8 fo	T SPONSOR: Beavercreek een Kensington Glen and oot wide sidewalk along the west aver Creek along the west side of
COMMENTS :	New project, not in the	current TIP.						
TOTAL COST (0	<b>00):</b> \$1,779 LE	ET TYPE: Local-let	A.Q. :	Exempt	LRTP GOAL: G2-1			
	PHASE	FUND	PRIOR	SFY2024	SFY2025	SFY2026	SFY2027	Future
	ENG	LOCAL			\$195			
	CON	CR				\$1,267		
	CON	LOCAL				\$317		
COUNTY, ROUT		380-06.38				1587 MVRPC #		T SPONSOR: Xenia
DESCRIPTION:		os, curb, sidewalks a	nd drive approa	ches.	•	g adding bike sharı	row signage/paint, rep	pair/replacement of existing and
COMMENTS :	New project recently a	pproved by the Board	a. I cucially fully					
	New project recently a	pproved by the Board ET TYPE: Local-let	A.Q. :	•	LRTP GOAL: G2-2			
COMMENTS :	New project recently a		•	•	-	SFY2026	SFY2027	Future
COMMENTS :	New project recently a	ET TYPE: Local-let	A.Q. :	Exempt	LRTP GOAL: G2-2		SFY2027	Future \$486

COUNTY, ROUTE, SECTION:	GRE - Kauffman Avenue Resurfacing			<b>ODOT PID #</b> 1218	343 MVRPC #	2868.3 <b>PROJECT</b>	SPONSOR: Greene County
DESCRIPTION: Kauffman Aven	ie from SR 444 to Zink Roa	d-Roadway resu	urfacing.				
COMMENTS : New project, no	in the current TIP.						
TOTAL COST (000): \$783 LET TYPE: Local-let A.Q.: Exempt LRTP GOAL: G2-2							
PHAS	E FUND	PRIOR	SFY2024	SFY2025	SFY2026	SFY2027	Future
CON	LOCAL					\$157	
CON	STP					\$627	
	•						

#### Table 4.1 RECOMMENDED SFY 2024 - SFY 2027 TRANSPORTATION IMPROVEMENT PROGRAM (HIGHWAY, BIKEWAY AND OTHER PROJECTS)

#### Greene County Projects

COUNTY, ROUTE, SECTION: GRE	- SR 835 Resurfacing	g		ODOT PID # 1218	845 MVRPC #	2869.3 <b>PROJECT</b>	SPONSOR: Beavercreek
DESCRIPTION: SR 835 from US 35 ea	astbound off-ramp to	US 35 flyover-Re	esurfacing consis	ting of milling and over	laying.		
COMMENTS : New project recently a	approved by the Board	d. Federally fund	ed phase occurs	beyond the TIP.			
TOTAL COST (000): \$593 L	ET TYPE: Local-let	<b>A.Q.</b> : E	Exempt	LRTP GOAL: G2-2			
PHASE	FUND	PRIOR	SFY2024	SFY2025	SFY2026	SFY2027	Future
ENG	LOCAL				\$75		
CON	LOCAL					\$104	
CON	STP					\$415	
							· · · · · · · · · · · · · · · · · · ·



## Miami Valley Regional Planning Commission

#### Table 4.2 RECOMMENDED SFY 2024 - SFY 2027 TRANSPORTATION IMPROVEMENT PROGRAM (HIGHWAY, BIKEWAY AND OTHER PROJECTS)

Miami County Projects

COUNTY, ROUTE, S		- Broadway Street ovements, Phase 1			<b>ODOT PID #</b> 11	9367 MVRPC #	2731.2 <b>PROJEC</b>	T SPONSOR: Covington
of	new pavement, curt	ide of the bridge over o and gutter, ADA cor of Local construction	npliant curb ran	nps, street lighting				onstruction including the installation
TOTAL COST (000)		ET TYPE: Traditiona		0	LRTP GOAL: G2-2	2		
	PHASE	FUND	PRIOR	SFY2024	SFY2025	SFY2026	SFY2027	Future
	ENG	LOCAL			\$380			
	ROW	LOCAL					\$190	
	CON	LOCAL						\$630
	CON	STP						\$1,280
COUNTY, ROUTE, S		71-06.38 reet to Rachel Ann B	oulevard-Additic	on of bicycle/pede				T SPONSOR: West Milton ne south side of the roadway, as well
as	pavement marking		ridge and addit	on of a barrier to				Iwater Crossings development.

TOTAL COST (000): \$2,273	Exempt	LRTP GOAL: G2-1					
PHASE	FUND	PRIOR	SFY2024	SFY2025	SFY2026	SFY2027	Future
ENG	LOCAL	\$210					
ROW	LOCAL			\$11			
CON	CR				\$962		
CON	LOCAL				\$1,090		



#### Table 4.2 RECOMMENDED SFY 2024 - SFY 2027 TRANSPORTATION IMPROVEMENT PROGRAM (HIGHWAY, BIKEWAY AND OTHER PROJECTS)

Miami County Projects

COUNTY, ROUT		Troy Riverfront ational Trail			<b>ODOT PID #</b> 12	677 MVRPC #	2863.7 <b>PROJEC</b>	T SPONSOR: Troy
DESCRIPTION:	project will also include square feet of private p	the construction of property that extends	an access point	at the top of the	levee and lighting and	signage along the r		wide paved multi-use trail. This roject also includes acquiring 1,000
COMMENTS :	New project, not in the	current TIP.						
TOTAL COST (0	<b>00):</b> \$1,145 LE	TTYPE: Local-let	<b>A.Q.</b> : E	Exempt	LRTP GOAL: G2-1			
	PHASE	FUND	PRIOR	SFY2024	SFY2025	SFY2026	SFY2027	Future
	ENG	LOCAL			\$94			
	ROW	LOCAL			\$20			
	CON	CR					\$750	
	CON	LOCAL					\$281	
		4 44 70						
COUNTY, ROUT		11-11.72				1678 MVRPC #		T SPONSOR: Troy
DESCRIPTION:		estrian islands will be	e installed and n					section to a multi-lane roundabout nps at each location. In addition, the
COMMENTS :	New project recently a			ded phase occurs	s beyond the TIP.			
TOTAL COST (0	<b>00):</b> \$5,158 LE	TTYPE: Local-let	<b>A.Q.</b> : E	Exempt	LRTP GOAL: G2-3			
	PHASE	FUND	PRIOR	SFY2024	SFY2025	SFY2026	SFY2027	Future
	ENG	LOCAL				\$516		
	CON	LOCAL						\$2,063
	001							

#### Table 4.3 RECOMMENDED SFY 2024 - SFY 2027 TRANSPORTATION IMPROVEMENT PROGRAM (HIGHWAY, BIKEWAY AND OTHER PROJECTS)

COUNTY, ROUTE, SECTION: MOT	/CLA070-17.38/00.00	0		<b>ODOT PID #</b> 101	172 MVRPC #	2585.3 <b>PROJECT</b>	SPONSOR: ODOT District-7
DESCRIPTION: I-70 from the Great M	iami River to 2,700' e	ast of the Montg	omery/Clark Cou	nty Line-Concrete pave	ment repair.		
COMMENTS : Decreased Federal and	nd State construction	funds to reflect of	changes in Ellis.				
TOTAL COST (000): \$3,130 L	ET TYPE: Traditiona	al <b>A.Q.</b> : E	Exempt	LRTP GOAL: G2-2			
PHASE	FUND	PRIOR	SFY2024	SFY2025	SFY2026	SFY2027	Future
ENG	STATE	\$166					
CON	NHPP			\$2,668			
CON	STATE			\$296			

COUNTY, ROUTE, SECTION:	MOT - Germantown St	reet Bike		ODOT PID # 113	448 MVRPC #	2393.7 PROJEC	T SPONSOR: Dayton
	Lanes						
DESCRIPTION: Germantown S	treet from the Edwin C. N	loses Boulevard to	Euclid Avenue-Ir	mplement a road diet to	reduce the throu	gh lanes from four lan	es to two lanes with a double left
	ike lanes. New pavemer						
COMMENTS : Revised project	t limits, construction dela	yed from SFY2024	to SFY2025, and	decreased Federal ar	d Local construct	on funds to reflect cha	anges in Ellis.
TOTAL COST (000): \$463	LET TYPE: Local-	let A.Q. :	Analyzed	LRTP GOAL: G2-1			
PHAS	E FUND	PRIOR	SFY2024	SFY2025	SFY2026	SFY2027	Future
ENG	STATE	\$3					
ENG	LOCAL	\$30					1
CON	LOCAL			\$107			
CON	TA			\$322			

DESCRIPTION: I-75 from approximate of a fourth lane in each COMMENTS : Increased Federal and	direction.	0	, ,	,	0	0 01	avement full depth and the addition
TOTAL COST (000): \$62,174 LI	ET TYPE: Traditiona	al <b>A.Q. :</b>	Analyzed	LRTP GOAL: G2-3	3		
PHASE	FUND	PRIOR	SFY2024	SFY2025	SFY2026	SFY2027	Future
ENG	STATE	\$105					
ENG	NHPP	\$853					
ENG	STATE	\$213					
ENG	NHPP		\$1,867				
ENG	STATE		\$489				
ENG	NHPP			\$480			· .
ENG	STATE			\$120			
CON	NHPP					\$50,269	1
CON	STATE					\$7,778	
Enha ESCRIPTION: West Stewart Street fm Street and Stewart Str OMMENTS : Increased Local const	eet and Hopeland Av ruction funds to refle	Boulevard to Ci venue. This imp ct changes in El	rovement will also lis.	is project that will add add pedestrian scale	lighting and decora	o ramps at the interse	SPONSOR: Dayton ctions of Stewart Street and Conley gs.
OTAL COST (000): \$558 LI	TTYPE: Local-let	A.Q. :	Exempt	LRTP GOAL: G2-3	3		
PHASE	FUND	PRIOR	SFY2024	SFY2025	SFY2026	SFY2027	Future
ENG	LOCAL		\$21				
CON	LOCAL				\$187		
	TA				\$350		



COUNTY, ROUT	E, SECTION: MOT	- Social Row Road, I	Phase		<b>ODOT PID #</b> 1151	191 MVRPC # 2	444.2 PROJECT	SPONSOR: Montgomery County
DESCRIPTION:	Social Row Road from proposed on the south existing shared use tra is Social Row Road fro proposed on the south side is proposed that v property.	side that will connect ill on the north side th om Waterbury Ridge side that will connect vill connect the existin	t an existing sha nat will remain or Lane to 300' eas t existing sidewa ng shared use tr	ared use trail at R be incorporated to of Paragon Roa alk to the west wi ail west of the pro	bobert F. Mays Park to the into the project with min ad-Widen roadway from th an existing shared us bject limits with a recent	he intersection of S nor improvements. two to five lanes w se trail at Robert F. tly constructed shar	heehan Road and So This project includes ith a two-way left turn Mays Park. A new 10 ed use trail constructe	Irn lane. A new 5' wide sidewalk is cial Row Road. There is an construction of PID 113360 which lane. A new 5' wide sidewalk is ' wide shared use trail on the north ed on the Randal Residence
COMMENTS : TOTAL COST (0		TUCTION TUNDES TO PETIEC	A.Q.: A		of PID 113360 will also	be done as part of t	inis project.	
	PHASE		PRIOR	SFY2024	SFY2025	SFY2026	SFY2027	Future
	ENG	LOCAL	\$547	01 12024	0112020	0112020		
	ROW	LOCAL	φστι	\$327				
	CON	LOCAL			\$4,531			
	CON	STP			\$4,894			
COUNTY, ROUT	Impro	- West Chambersbur	-		<b>ODOT PID #</b> 1169			SPONSOR: Huber Heights
DESCRIPTION:	on the north side of the a crest area in the pav	e road along with cur ement.	b on both sides,	water main, and				ewalk/bikepath will be constructed way will be adjusted to eliminate
COMMENTS :	Increased Local constr		0					
TOTAL COST (0		ET TYPE: Local-let	<b>A.Q.</b> : E		LRTP GOAL: G2-3			
	PHASE	FUND	PRIOR	SFY2024	SFY2025	SFY2026	SFY2027	Future
	ENG	LOCAL		\$10				
	ROW	LOCAL			\$150			
	CON	LOCAL					\$5,100	
	CON	STP					\$1,935	
	CON	TA					\$242	



COUNTY, ROUTE, SECTION: MOTO	04-19.30			ODOT PID # 1172	239 MVRPC #	2641.3 <b>PROJECT</b>	SPONSOR: ODOT District-7
DESCRIPTION: SR 4 at Stanley Avenue	e-Roadway restorati	on.					
COMMENTS : Increased Federal NHF	P and State constru	uction funds and	decreased Fede	ral Other construction for	unds to reflect cha	inges in Ellis.	
TOTAL COST (000): \$6,934 LE	T TYPE: Traditiona	al <b>A.Q.</b> : E	Exempt	LRTP GOAL: G2-2			
PHASE	FUND	PRIOR	SFY2024	SFY2025	SFY2026	SFY2027	Future
ENG	STATE	\$688					
ENG	STATE		\$6				
CON	NHPP			\$3,564			
CON	OTH			\$1,428			
CON	STATE			\$1,248			
	•	-	-				

	MOT - South Dixie Drive Resurfacing, Ph. 2			<b>ODOT PID #</b> 121	588 MVRPC #	2847.3 <b>PROJECT</b>	SPONSOR: Moraine
<b>DESCRIPTION:</b> South Dixie Drive	from Hoyle Place to the M	Moraine north co	rp limit-Roadway	resurfacing and paver	nent striping.		
COMMENTS : New project, not in	n the current TIP.						
TOTAL COST (000): \$385	LET TYPE: Traditiona	al <b>A.Q.</b> : E	Exempt	LRTP GOAL: G2-2			
PHASE	FUND	PRIOR	SFY2024	SFY2025	SFY2026	SFY2027	Future
ENG	LOCAL			\$7			
CON	LOCAL				\$150		
CON	STP				\$227		

Pinnacle Road Resurfacing         DESCRIPTION:       Infirmary Road from Germantown Pike to Pin Miamisburg Road-Roadway mill and fill.         COMMENTS :       New project recently approved by the Board.         TOTAL COST (000):       \$800       LET TYPE:       Traditional         PHASE       FUND       ENG       LOCAL	nacle Road (excluding sectio	rally funded phase occurs A.Q.: Exempt			Pinnacle Road from	Infirmary Road to Soldiers Home-
COMMENTS :         New project recently approved by the Board.           TOTAL COST (000):         \$800         LET TYPE:         Traditional           PHASE         FUND	· ·	A.Q.: Exempt	-			
PHASE FUND	A.Q.: Exempt	· · ·	LRTP GOAL: G2-2			
ENG LOCAL	PRIOR SFY2024	DR SFY2024	SFY2025	SFY2026	SFY2027	Future
				\$68		
CON LOCAL						\$154
CON STP						\$579



Montgomery County Projects

COUNTY, ROUTE, SECTION: MOT - Resur	Arlington Road			<b>ODOT PID #</b> 121	592 MVRPC # 2	2849.3 <b>PROJECT</b>	SPONSOR: Brookville
DESCRIPTION: Arlington Road from W New pavement marking	s will also be install	ed.			okville north corp lin	nit-Resurfacing includ	ing 1.5" mill and 1.5" overlay.
COMMENTS : New project recently ap	proved by the Boar	d. Federally fund	led phase occurs	beyond the TIP.			
TOTAL COST (000): \$718 LE	T TYPE: Traditiona	al <b>A.Q.</b> : E	Exempt	LRTP GOAL: G2-2			
PHASE	FUND	PRIOR	SFY2024	SFY2025	SFY2026	SFY2027	Future
ENG	LOCAL				\$61		
CON	LOCAL						\$197
CON	STP						\$460
	Price Bridge BP			ODOT PID # 121			SPONSOR: MCD
DESCRIPTION: Bridge over the Great N			-		ig paint and re-pain	t the pedestrian bridge	9.
COMMENTS : New project recently ap			-	-			
			vomnt				
TOTAL COST (000): \$481 LE	T TYPE: Traditiona	al <b>A.Q.</b> : E	zempt	LRTP GOAL: G2-2			
TOTAL COST (000): \$481 LE PHASE	FUND	PRIOR	SFY2024	SFY2025	SFY2026	SFY2027	Future
	-		•		SFY2026	SFY2027	Future \$159
PHASE	FUND		•		SFY2026	SFY2027	
PHASE CON	FUND LOCAL		•		SFY2026	SFY2027	\$159
PHASE CON CON	FUND LOCAL TA	PRIOR	•	SFY2025			\$159 \$322
PHASE CON CON CON	FUND LOCAL TA Shiloh Springs Roa	PRIOR	•				\$159
PHASE CON CON CON CON CON COUNTY, ROUTE, SECTION: MOT Resur DESCRIPTION: Shiloh Springs Road fro	FUND LOCAL TA Shiloh Springs Roa	<b>PRIOR</b>	SFY2024	SFY2025 ODOT PID # 1218	597 <b>MVRPC #</b> 2	2851.3 <b>PROJECT</b>	\$159 \$322
PHASE CON CON CON CON CON CON CON CON CON CON	FUND LOCAL TA Shiloh Springs Roa facing om Diamond Mill Ro	PRIOR d d ad to Oakes Roa	SFY2024	SFY2025 ODOT PID # 1218	597 <b>MVRPC #</b> 2	2851.3 <b>PROJECT</b>	\$159 \$322 SPONSOR: Trotwood
PHASE CON CON CON CON CON CON COUNTY, ROUTE, SECTION: MOT Resur DESCRIPTION: Shiloh Springs Road fro pavement markings. COMMENTS : New project recently ap	FUND LOCAL TA Shiloh Springs Roa facing om Diamond Mill Ro	PRIOR d d ad to Oakes Roa	SFY2024	SFY2025 ODOT PID # 1218	597 <b>MVRPC #</b> 2	2851.3 <b>PROJECT</b>	\$159 \$322 SPONSOR: Trotwood
PHASE CON CON CON CON CON CON COUNTY, ROUTE, SECTION: MOT Resur DESCRIPTION: Shiloh Springs Road fro pavement markings. COMMENTS : New project recently ap	FUND LOCAL TA Shiloh Springs Roa facing om Diamond Mill Ro	PRIOR d d ad to Oakes Roa	SFY2024	SFY2025 ODOT PID # 1218 ning and asphalt concre	597 <b>MVRPC #</b> 2	2851.3 <b>PROJECT</b>	\$159 \$322 SPONSOR: Trotwood
PHASE CON CON CON CON CON CON CON CON	FUND LOCAL TA Shiloh Springs Roa facing om Diamond Mill Ro oproved by the Board T TYPE: Traditiona	PRIOR d ad to Oakes Roa d. al A.Q. : E	SFY2024 ad-Pavement plan	ODOT PID # 1218 ning and asphalt concre LRTP GOAL: G2-2	597 <b>MVRPC #</b> 2 ete overlay. Also inc	2851.3 <b>PROJECT</b> cluded are adjusting w	\$159 \$322 SPONSOR: Trotwood ater valves to grade and new



CON

CON

LOCAL

STP

\$123

\$494

Montgomery County Projects

COUNTY, ROUT	E, SECTION: MOT - Resurf	Poe/Wyse/Miller acing			<b>ODOT PID #</b> 1215	599 <b>MVRPC #</b> 28	52.3 PROJECT	SPONSOR: Vandalia	
	Road-Roadway milling a	and resurfacing incl	uding new paver	ment markings.	-	Webster Street, and	Miller Lane from Be	nchwood Road to Stop Eight	
COMMENTS :	New project recently ap	proved by the Board	d. Federally fund	led phase occurs	beyond the TIP.				
TOTAL COST (0	00): \$1,256 LE	T TYPE: Traditiona	al <b>A.Q.</b> : E	Exempt	LRTP GOAL: G2-2				
	PHASE	FUND	PRIOR	SFY2024	SFY2025	SFY2026	SFY2027	Future	
	ENG	LOCAL					\$104		
	CON	LOCAL						\$308	
	CON	STP						\$843	
		-	-	-	- 	-	•		
COUNTY, ROUT	, Ph. 2	West Third Cycle T			<b>ODOT PID #</b> 1216			SPONSOR: Dayton	
DESCRIPTION:	West Third Street from	Broadway Street to	James H. McGe	e Boulevard-Rec	duce the traffic lanes fro	m 5 substandard lar	es to 3 lanes with a s	separated two-way cycle track.	
COMMENTS :	New project recently ap	proved by the Board	d. Federally fund	led phase occurs	beyond the TIP.				
TOTAL COST (0	00): \$1028 LE	T TYPE: Local-let	AQ · A	Analyzed	LRTP GOAL: G2-1				
			7.0.40,117						
	PHASE	FUND	PRIOR	SFY2024	SFY2025	SFY2026	SFY2027	Future	
	, , ,				•	SFY2026	SFY2027 \$80	Future	
	PHASE	FUND			•	SFY2026		Future \$749	
	PHASE	FUND LOCAL			•	SFY2026			
	PHASE ENG CON	FUND LOCAL CR			•	SFY2026		\$749	
COUNTY, ROUT	PHASE ENG CON CON E, SECTION: MOT -	FUND LOCAL CR	PRIOR		•		\$80	\$749	
COUNTY, ROUT DESCRIPTION:	PHASE ENG CON CON E, SECTION: MOT - Improv Gettysburg Avenue fron project also includes ne	FUND LOCAL CR LOCAL Gettysburg Avenue rements, Ph. 4 n Hoover Avenue to w ADA curb ramps	PRIOR	SFY2024	SFY2025 ODOT PID # 1216	626 <b>MVRPC #</b> 28	\$80 54.2 <b>PROJECT</b>	\$749 \$199	
COUNTY, ROUT DESCRIPTION: COMMENTS :	PHASE ENG CON CON E, SECTION: MOT - Improv Gettysburg Avenue fron project also includes ne New project recently ap	FUND LOCAL CR LOCAL Gettysburg Avenue rements, Ph. 4 n Hoover Avenue to w ADA curb ramps proved by the Board	PRIOR PRIOR Gardendale Ava and a multiuse s d. Federally func	SFY2024 SFY2024 enue-Reconstruction side path. led phase occurs	SFY2025 ODOT PID # 1216 tion including new pave beyond the TIP.	626 <b>MVRPC #</b> 28	\$80 54.2 <b>PROJECT</b>	\$749 \$199 SPONSOR: Dayton	
COUNTY, ROUT DESCRIPTION:	PHASE ENG CON CON E, SECTION: MOT - Improv Gettysburg Avenue fron project also includes ne New project recently ap	FUND LOCAL CR LOCAL Gettysburg Avenue rements, Ph. 4 n Hoover Avenue to w ADA curb ramps	PRIOR	SFY2024 SFY2024 enue-Reconstruction side path. led phase occurs	SFY2025 ODOT PID # 1216	626 <b>MVRPC #</b> 28	\$80 54.2 <b>PROJECT</b>	\$749 \$199 SPONSOR: Dayton	
COUNTY, ROUT DESCRIPTION: COMMENTS :	PHASE ENG CON CON E, SECTION: MOT - Improv Gettysburg Avenue fron project also includes ne New project recently ap	FUND LOCAL CR LOCAL Gettysburg Avenue rements, Ph. 4 n Hoover Avenue to w ADA curb ramps proved by the Board	PRIOR PRIOR Gardendale Ava and a multiuse s d. Federally func	SFY2024 SFY2024 enue-Reconstruction side path. led phase occurs	SFY2025 ODOT PID # 1216 tion including new pave beyond the TIP.	626 <b>MVRPC #</b> 28	\$80 54.2 <b>PROJECT</b>	\$749 \$199 SPONSOR: Dayton	
COUNTY, ROUT DESCRIPTION: COMMENTS :	PHASE ENG CON CON E, SECTION: MOT - Improv Gettysburg Avenue from project also includes ne New project recently ap 100): \$4,095 LE	FUND LOCAL CR LOCAL Gettysburg Avenue rements, Ph. 4 n Hoover Avenue to w ADA curb ramps proved by the Board T TYPE: Local-let	PRIOR Gardendale Aviand a multiuse s d. Federally funct A.Q. : E	SFY2024 enue-Reconstruc side path. led phase occurs Exempt	ODOT PID # 1216 tion including new pave beyond the TIP. LRTP GOAL: G2-2	626 <b>MVRPC #</b> 28 ement, base, curb, w	\$80 154.2 <b>PROJECT</b> alk, streetlights, catcl	\$749 \$199 SPONSOR: Dayton h basins, and traffic signals. The	
COUNTY, ROUT DESCRIPTION: COMMENTS :	PHASE ENG CON CON E, SECTION: MOT - Improv Gettysburg Avenue from project also includes ne New project recently ap New project recently ap 100): \$4,095 LE PHASE	FUND LOCAL CR LOCAL Gettysburg Avenue rements, Ph. 4 n Hoover Avenue to w ADA curb ramps proved by the Board T TYPE: Local-let FUND	PRIOR Gardendale Aviand a multiuse s d. Federally funct A.Q. : E	SFY2024 enue-Reconstruc side path. led phase occurs Exempt	ODOT PID # 1216 tion including new pave beyond the TIP. LRTP GOAL: G2-2	626 <b>MVRPC #</b> 28 ement, base, curb, w	\$80 54.2 PROJECT alk, streetlights, catcl SFY2027	\$749 \$199 SPONSOR: Dayton h basins, and traffic signals. The	



CON

STP

\$2,809

ESCRIPTION: Smithville Road fro project also includ	Reconstruction, Ph. 2 om Huffman Avenue to Ea es new wider walks, ADA tly approved by the Board	curb ramps an	nd a multiuse side	path.	nt, base, curb, walk,	streetlights, catch ba	asins, and traffic signals. The
OTAL COST (000): \$2,972	LET TYPE: Local-let	A.Q. :	Exempt	LRTP GOAL: G2-2	2		
PHASE	FUND	PRIOR	SFY2024	SFY2025	SFY2026	SFY2027	Future
ENG	LOCAL					\$120	
ROW	LOCAL						\$100
CON	LOCAL						\$688
CON	STP						\$2,064
OUNTY, ROUTE, SECTION:	10T - Dayton Main Street			<b>ODOT PID #</b> 12	1630 MVRPC #	2856.7 <b>PROJEC</b>	T SPONSOR: Davton

Impl	overnenis, Pri. Z						
<b>DESCRIPTION:</b> Main Street in Dayton	from First Street to S	econd Street an	d from Fourth Str	reet to Sixth Street-Rep	lace the brick pavers	with sidewalks. Thi	s replacement will update the
uneven bricks with a s	smooth walkway. The	updates include	e new sidewalks,	curb, landscaping, and	pedestrian amenitie	S.	
COMMENTS : New project recently a	approved by the Board	d. Federally fund	ed phase occurs	beyond the TIP.			
TOTAL COST (000): \$984 L	ET TYPE: Local-let	<b>A.Q.</b> : E	xempt	LRTP GOAL: G2-1			
PHASE	FUND	PRIOR	SFY2024	SFY2025	SFY2026	SFY2027	Future
ENG	LOCAL					\$35	
CON	LOCAL						\$199
CON	ТА						\$750

COUNTY, ROUTE, SECTIO	DN: MOT - F Improve	ounders Pedestria ment	n		<b>ODOT PID #</b> 121	631 MVRPC #	2857.7 <b>PROJECT</b>	SPONSOR: Kettering
DESCRIPTION: Founders Spauldin		earch Boulevard to	0 1,925' northeas	st-Construction o	f a 5' wide sidewalk th	at will meet with an	existing sidewalk that	connects to College Drive and
COMMENTS : New proj	ect, not in the cu	irrent TIP.						
TOTAL COST (000): \$44	5 <b>LET</b>	TYPE: Local-let	<b>A.Q.</b> : E	xempt	LRTP GOAL: G2-1			
	PHASE	FUND	PRIOR	SFY2024	SFY2025	SFY2026	SFY2027	Future
	ENG	LOCAL		\$10				
	ROW	LOCAL			\$35			
	CON	CR					\$240	
	CON	LOCAL					\$160	

Montgomery County Projects

OMMENTS : New project, not in the	current TIP.						•
OTAL COST (000): \$1,101	ET TYPE: Local-let	A.Q. :	Exempt	LRTP GOAL: G2-	2		
PHASE	FUND	PRIOR	SFY2024	SFY2025	SFY2026	SFY2027	Future
ROW	LOCAL			\$50			
CON	CR					\$631	
CON	LOCAL					\$421	
Impro DESCRIPTION: Dorothy Lane from Hai	lleywood Drive and o Kroger access drive.	on the south sid	e of Dorothy Lane	rlay. Also included is from Woodman Cent		ared-use path on the	CT SPONSOR: Kettering e north side of Dorothy Lane from eet lighting will be constructed from
DESCRIPTION: Dorothy Lane from Hai Wilmington Pike to Val Hobart Avenue to the H New project recently a	ovements ig Avenue to Woodn leywood Drive and o Kroger access drive.	on the south sid	e of Dorothy Lane	rlay. Also included is from Woodman Cent	construction of a sh er Drive to Woodma	ared-use path on the	north side of Dorothy Lane from
DESCRIPTION: Dorothy Lane from Hai Wilmington Pike to Val Hobart Avenue to the P COMMENTS : New project recently a	vements ig Avenue to Woodn leywood Drive and c Kroger access drive. pproved by the Boar	on the south sid	e of Dorothy Lane	rlay. Also included is from Woodman Cent beyond the TIP.	construction of a sh er Drive to Woodma	ared-use path on the	north side of Dorothy Lane from
DESCRIPTION: Dorothy Lane from Hai Wilmington Pike to Val Hobart Avenue to the H New project recently a TOTAL COST (000): \$3,701 LE	Avenue to Woodn ig Avenue to Woodn leywood Drive and of Kroger access drive. pproved by the Boar ET TYPE: Local-let	n the south sid rd. Federally fun <b>A.Q. :</b>	e of Dorothy Lane ided phase occurs Exempt	rlay. Also included is from Woodman Cent beyond the TIP. LRTP GOAL: G2-	construction of a sh er Drive to Woodma	ared-use path on the n Drive. Finally, stre	e north side of Dorothy Lane from eet lighting will be constructed from
Impro DESCRIPTION: Dorothy Lane from Hai Wilmington Pike to Val Hobart Avenue to the H COMMENTS : New project recently a FOTAL COST (000): \$3,701 LE PHASE	Avenue to Woodn ig Avenue to Woodn leywood Drive and of Kroger access drive. pproved by the Boar ET TYPE: Local-let FUND LOCAL LOCAL	n the south sid rd. Federally fun <b>A.Q. :</b>	e of Dorothy Lane ided phase occurs Exempt	rlay. Also included is from Woodman Cent beyond the TIP. LRTP GOAL: G2-	construction of a sh er Drive to Woodma 3 SFY2026	ared-use path on the n Drive. Finally, stre	e north side of Dorothy Lane from eet lighting will be constructed from Future
Impro DESCRIPTION: Dorothy Lane from Hai Wilmington Pike to Val Hobart Avenue to the H COMMENTS : New project recently a TOTAL COST (000): \$3,701 LE PHASE ENG	Avenue to Woodn leywood Drive and of Kroger access drive. pproved by the Boar ET TYPE: Local-let FUND LOCAL LOCAL LOCAL	n the south sid rd. Federally fun <b>A.Q. :</b>	e of Dorothy Lane ided phase occurs Exempt	rlay. Also included is from Woodman Cent beyond the TIP. LRTP GOAL: G2-	construction of a sh er Drive to Woodma 3 SFY2026	ared-use path on the n Drive. Finally, stre SFY2027	Future     \$1,464
Impro DESCRIPTION: Dorothy Lane from Hai Wilmington Pike to Val Hobart Avenue to the H COMMENTS : New project recently a TOTAL COST (000): \$3,701 LE PHASE ENG ROW	Avenue to Woodn ig Avenue to Woodn leywood Drive and of Kroger access drive. pproved by the Boar ET TYPE: Local-let FUND LOCAL LOCAL	n the south sid rd. Federally fun <b>A.Q. :</b>	e of Dorothy Lane ided phase occurs Exempt	rlay. Also included is from Woodman Cent beyond the TIP. LRTP GOAL: G2-	construction of a sh er Drive to Woodma 3 SFY2026	ared-use path on the n Drive. Finally, stre SFY2027	e north side of Dorothy Lane from eet lighting will be constructed from Future

COUNTY, ROUT	E, SECTION: MO	T - Wilmington Pike			ODOT PID # 121	637 MVRPC #	2860.3 <b>PROJECT</b>	SPONSOR:	Kettering	
	Res	surfacing							-	
DESCRIPTION: Wilmington Pike from Smithville Road to the Kettering north corp limit-Roadway milling and resurfacing including replacing sections of curb that have deteriorated. New										
thermoplastic pavement markings and raised pavement markers will also be installed.										
COMMENTS :	New project, not in th	ne current TIP.								
TOTAL COST (000): \$977 LET TYPE: Local-let A.Q.: Exempt LRTP GOAL: G2-2										
	PHASE	FUND	PRIOR	SFY2024	SFY2025	SFY2026	SFY2027	Future		
	CON	LOCAL					\$391			
	CON	STP					\$586			



Amendment #8 SFY 2024-2027 5/29/24

COUNTY, ROUTE	, SECTION: MOT - Resur	- Diamond Mill Road facing			<b>ODOT PID #</b> 1216	671 <b>MVRPC #</b> 28	61.3 <b>PROJECT</b>	SPONSOR: Montgomery County
DESCRIPTION:	Diamond Mill Road fror	n Little Twin Creek to	o Dayton-Farme	rsville Road-Millin	ng and resurfacing of th	e roadway.		
COMMENTS :	New project, not in the	current TIP.						
TOTAL COST (00	<b>0):</b> \$1,595 LE	TTYPE: Local-let	<b>A.Q.</b> : E	Exempt	LRTP GOAL: G2-2			
	PHASE	FUND	PRIOR	SFY2024	SFY2025	SFY2026	SFY2027	Future
	CON	LOCAL				\$718		
	CON	STP				\$877		
		constructed on the r more Road will be re	north side of Nee constructed.	edmore Road we	st of North Dixie Drive a			illing and resurfacing. In addition, xie Drive & Needmore Road and
TOTAL COST (00	<b>0):</b> \$2,764 LE	TTYPE: Local-let	A.Q. : E	Exempt	LRTP GOAL: G2-3			
	PHASE	FUND	PRIOR	SFY2024	SFY2025	SFY2026	SFY2027	Future
	ENG	LOCAL				\$335		
	ROW	LOCAL					\$20	
	CON	LOCAL						\$723
	CON	STP						\$1,686



#### Table 4.4 RECOMMENDED SFY 2024 - SFY 2027 TRANSPORTATION IMPROVEMENT PROGRAM (HIGHWAY, BIKEWAY AND OTHER PROJECTS)

#### Warren County Projects

COUNTY, ROUTE, SEC	CTION: WAR - Path	Central Greenway	Bike		<b>ODOT PID #</b> 121	844 MVRPC # 2	867.7 <b>PROJEC</b>	<b>FSPONSOR:</b> Springboro		
Cons	truction of a portior	of the Central Gre	enway multi-use	path.		ity Park's recently c	ompleted bicycle pur	np tracks, DK Bike Park-		
COMMENTS: New project recently approved by the Board. Federally funded phase occurs beyond the TIP.										
TOTAL COST (000): \$1,052 LET TYPE: Traditional A.Q.: Exempt LRTP GOAL: G2-1										
	PHASE	FUND	PRIOR	SFY2024	SFY2025	SFY2026	SFY2027	Future		
	ENG	LOCAL			\$124					
	ROW	LOCAL				\$16				
	CON	CR						\$720		
	CON	LOCAL						\$191		
				-	•		•			

	R - Pennyroyal Road			ODOT PID # 121	846 MVRPC #	2866.3 <b>PROJECT</b>	SPONSOR: Springboro			
Res	surfacing									
<b>DESCRIPTION:</b> Pennyroyal Road from the south intersection with Clearcreek-Franklin Road to SR 741-Milling and resurfacing of the roadway.										
COMMENTS: New project recently approved by the Board. Federally funded phase occurs beyond the TIP.										
TOTAL COST (000): \$951       LET TYPE: Traditional       A.Q.: Exempt       LRTP GOAL: G2-2										
PHASE	FUND	PRIOR	SFY2024	SFY2025	SFY2026	SFY2027	Future			
ENG	LOCAL				\$81					
CON	LOCAL						\$174			
CON	STP						\$696			



#### Table 4.5 RECOMMENDED SFY 2024 - SFY 2027 TRANSPORTATION IMPROVEMENT PROGRAM (HIGHWAY, BIKEWAY AND OTHER PROJECTS)

All County Projects

COUNTY, ROUTE, SECTION: D07/ Plan	D08 - MVRPC SS4A ning			<b>ODOT PID #</b> 121	318 MVRPC #	2865.8 <b>PROJE</b>	CT SPONSOR:	MVRPC	
DESCRIPTION: MVRPC Planning Area-State Safety match to Safe Streets For All award to develop a comprehensive safety plan.									
COMMENTS: New project, not in the current TIP.									
TOTAL COST (000):         \$100         LET TYPE:         Non-let         A.Q.:         Exempt         LRTP GOAL:         G1									
PHASE	FUND	PRIOR	SFY2024	SFY2025	SFY2026	SFY2027	Future		
ENG	STATE			\$100				<u>.</u>	



#### Table 4.6 - DETAILED PROJECT INFORMATION FOR STATEWIDE LINE ITEMS LISTED IN TABLE 4.5

MMENTS : Increased Local cons	truction funds to ref	ect changes in E	illis.				
<b>TAL COST (000):</b> \$2,500	.ET TYPE: Traditio	nal A.Q. :	Exempt	LRTP GOAL: G2-	2		
PHASE	FUND	PRIOR	SFY2024	SFY2025	SFY2026	SFY2027	Future
ENG	STATE	\$43					
CON	LOCAL			\$521			
CON	STD			\$1,936			
IMENTS : Increased Federal an AL COST (000): \$2,115 L	d Local construction		Exempt	LRTP GOAL: G2-	2		
PHASE	FUND	PRIOR	SFY2024	SFY2025	SFY2026	SFY2027	Future
ENG	STATE	\$16					
CON	LOCAL			\$420			
CON	NHPP			\$712			
				\$968			
CON	STD			\$300			
CON OUNTY, ROUTE, SECTION: D08 - ESCRIPTION: Various locations in E OMMENTS : Increased Federal an	Noise Walls FY202 District 8-Replace ar d State construction	d rehabilitate noi funds and delete	ed Local constructi	ODOT PID # 11 ch have been damag on funds to reflect ch	anges in Ellis.	2605.8 <b>PROJEC</b>	T SPONSOR: ODOT District-8
CON DUNTY, ROUTE, SECTION: D08 - ESCRIPTION: Various locations in E DMMENTS : Increased Federal an DTAL COST (000): \$3,999 L	Noise Walls FY202 District 8-Replace ar d State constructior .ET TYPE: Traditio	d rehabilitate noi funds and deleten nal <b>A.Q.</b> :	ed Local constructi Exempt	ODOT PID # 11 ch have been damag on funds to reflect ch LRTP GOAL: G2-	ed. anges in Ellis. 2		
CON OUNTY, ROUTE, SECTION: D08 - ESCRIPTION: Various locations in E OMMENTS : Increased Federal an OTAL COST (000): \$3,999 L PHASE	Noise Walls FY202 District 8-Replace ar d State construction .ET TYPE: Traditio FUND	d rehabilitate noi funds and deleten nal A.Q. : PRIOR	ed Local constructi	ODOT PID # 11 ch have been damag on funds to reflect ch	ed. anges in Ellis.	2605.8 PROJEC	T SPONSOR: ODOT District-8
CON DUNTY, ROUTE, SECTION: D08 - ESCRIPTION: Various locations in E DMMENTS : Increased Federal an DTAL COST (000): \$3,999 L PHASE ENG	Noise Walls FY202 District 8-Replace ar d State construction ET TYPE: Traditio FUND STATE	d rehabilitate noi funds and deleten nal <b>A.Q.</b> :	ed Local constructi Exempt	ODOT PID # 11 ch have been damag on funds to reflect ch LRTP GOAL: G2-	ed. anges in Ellis. 2 SFY2026		
CON OUNTY, ROUTE, SECTION: D08 - ESCRIPTION: Various locations in E OMMENTS : Increased Federal an OTAL COST (000): \$3,999 L PHASE	Noise Walls FY202 District 8-Replace ar d State construction .ET TYPE: Traditio FUND	d rehabilitate noi funds and deleten nal A.Q. : PRIOR	ed Local constructi Exempt	ODOT PID # 11 ch have been damag on funds to reflect ch LRTP GOAL: G2-	ed. anges in Ellis. 2		



Amendment #8 SFY 2024-2027

#### Table 4.6 - DETAILED PROJECT INFORMATION FOR STATEWIDE LINE ITEMS LISTED IN TABLE 4.5

COUNTY, ROUTE, SECTION: GRE - Culverts FY2026 - SLI-009 ODOT PID # 112995 MVRPC # 2833.5 PROJECT SPONSOR: ODOT District-8										
DESCRIPTION: US 35 just west of Nort	h Jeffersonville Roa	d-Pave invert.	US 68 at Dowdell							
COMMENTS : Decreased Federal STI	D and State constru	ction funds to re	eflect changes in E	Ellis.						
TOTAL COST (000): \$486 LE	T TYPE: Traditiona	al A.Q. :	Exempt	LRTP GOAL: G2-2						
			•	-						
PHASE	FUND	PRIOR	SFY2024	SFY2025	SFY2026	SFY2027	Future			
CON	NHPP				\$352					
CON	STATE				\$97					
CON	STD				\$37					
	•	•			•	•	·			
COUNTY, ROUTE, SECTION: MOT07	0/075-11.30/03.73L	- SLI-009		ODOT PID # 114	955 MVRPC# 2	634.5 PROJECT	SPONSOR: ODOT District-7			
DESCRIPTION: I-70 at SR 48 and I-75	at SR 725-Place ep	oxy wearing sur	face on bridge de	cks.						
<b>COMMENTS :</b> Increased Federal and	State construction f	unds to reflect c	hanges in Ellis.							
TOTAL COST (000): \$338 LET TYPE: Traditional A.Q.: Exempt LRTP GOAL: G2-2										
							-			
PHASE	FUND	PRIOR	SFY2024	SFY2025	SFY2026	SFY2027	Future			
ENG	STATE	\$15								
CON	NHPP			\$291						
CON	STATE			\$32						
		•	•		•	•				
COUNTY, ROUTE, SECTION: MIA - C				<b>ODOT PID #</b> 115	142 MVRPC # 2	635.8 PROJECT	SPONSOR: ODOT District-7			
<b>DESCRIPTION:</b> Various locations in Dis	•	•								
COMMENTS : State R/W funds delaye	ed from SFY2024 to	SFY2025 to ref	flect changes in E	llis.						
TOTAL COST (000): \$554 LE	T TYPE: Traditiona	al <b>A.Q.</b> :	Exempt	LRTP GOAL: G2-2						
PHASE	FUND	PRIOR	SFY2024	SFY2025	SFY2026	SFY2027	Future			
ENG	STATE	\$46								
ENG	STATE	\$23								
ENG	STATE		\$92							
	and the second									
ROW	STATE			\$60						
ROW	STATE STATE			\$60	\$333					



#### Table 4.6 - DETAILED PROJECT INFORMATION FOR STATEWIDE LINE ITEMS LISTED IN TABLE 4.5

COUNTY, ROUTE, SECTION: D07 - BH FY26 - SLI-009 ODOT PID # 116930 MVRPC # 2639.5 PROJECT SPONSOR: ODOT District-7										
<b>DESCRIPTION:</b> Various bridges in Distr	-									
<b>COMMENTS :</b> Increased Federal and	State construction fu	unds to reflect ch	nanges in Ellis.							
TOTAL COST (000): \$243 LE	T TYPE: Traditiona	I <b>A.Q.</b> : E	Exempt	LRTP GOAL: G2-2						
PHASE	FUND	PRIOR	SFY2024	SFY2025	SFY2026	SFY2027	Future			
CON	NHPP				\$138					
CON	STATE				\$40					
CON	STD				\$65					
COUNTY, ROUTE, SECTION: GRE235				<b>ODOT PID #</b> 1180			SPONSOR: ODOT District-8			
DESCRIPTION: SR 235 at Byron Road- south leg of Byron Road-	Improve the intersed	ction by construc	cting an eastbour	nd SR 235 left turn lane	, relocating the nort	h leg of Byron Road a	nd installing a cul-de-sac on the			
COMMENTS : Addeded Federal and S		Y2024 to reflect	changes in Ellis							
TOTAL COST (000): \$2,654 LET TYPE: Traditional A.Q.: Exempt LRTP GOAL: G2-3										
PHASE	FUND	PRIOR	SFY2024	SFY2025	SFY2026	SFY2027	Future			
ENG	HSIP	\$294	0112021	0.11010	0.112020					
ENG	STATE	\$33								
ENG	HSIP	ψ33	\$6							
ENG	STATE		\$1							
ENG	HSIP		ΨΙ	\$41						
ROW	HSIP			\$315						
ENG	STATE			\$5						
ROW	STATE			\$35						
CON	HSIP			φ <b>3</b> 5	\$1.620					
CON	STATE				\$306					
	OTATE				\$300					
COUNTY, ROUTE, SECTION: MOT - F	Perry Twp SLI-012			<b>ODOT PID #</b> 120 <sup>-</sup>	164 MVRPC # 2	2779.4 <b>PROJECT</b>	SPONSOR: ODOT District-7			
DESCRIPTION: Perry Township in Mon	tgomery County-Saf	ety sign grant to	combat run off t	he road and intersection	n crashes.					
COMMENTS : Decreased Federal con	• • •									
TOTAL COST (000): \$22 LE	T TYPE: Non-let	A.Q. : E	Exempt	LRTP GOAL: G2-3						
PHASE	FUND	PRIOR	SFY2024	SFY2025	SFY2026	SFY2027	Future			
CON	HSIP		\$22							



#### Table 4.6 - DETAILED PROJECT INFORMATION FOR STATEWIDE LINE ITEMS LISTED IN TABLE 4.5

COUNTY, ROUTE, SECTION: GRE - C	ulverts FY2026 - SLI-013		ODOT PID # 1212	256 MVRPC # 28	32.5 PROJECT	SPONSOR: ODOT District-8				
DESCRIPTION: US 42 just south of Hick	man Road-Sprayline head	valls.								
COMMENTS : Decreased State construction funds to reflect changes in Ellis.										
TOTAL COST (000): \$1,192 LET TYPE: Non-let A.Q.: Exempt LRTP GOAL: G2-2										
PHASE	FUND PRIC	OR SFY2024	SFY2025	SFY2026	SFY2027	Future				
CON	STATE			\$1,192						
		•	•		•	•				
COUNTY, ROUTE, SECTION: MOT/CL	A - ST FY25 - SLI-013		ODOT PID # 1214	36 MVRPC # 28	334.3 PROJECT	SPONSOR: ODOT District-7				
DESCRIPTION: US 35 from the New Lei Pavement repair.	banon west corp limit to one	e mile east, US 35 from 9	30' west of South Union	Road to Lawncrest	Avenue and an addit	tional location in Clark County-				
<b>COMMENTS</b> : Revised project name a	nd location and increased S	State construction funds to	o reflect changes in Ellis	S.						
TOTAL COST (000): \$480 LE	TTYPE: Traditional	A.Q.: Exempt	LRTP GOAL: G2-2							
PHASE	FUND PRIC	OR SFY2024	SFY2025	SFY2026	SFY2027	Future				
CON	STATE		\$480							

49





10 North Ludlow St., Suite 700 Dayton, Ohio 45402

#### **RESOLUTION 24-020**

#### AMENDING THE SFY2024-SFY2027 TRANSPORTATION IMPROVEMENT PROGRAM

**WHEREAS**, the Miami Valley Regional Planning Commission is designated as the Metropolitan Planning Organization (MPO) by the Governor acting through the Ohio Department of Transportation in cooperation with locally elected officials for Greene, Miami and Montgomery Counties including the jurisdictions of Carlisle, Franklin, Springboro and Franklin Township in Warren County; and

**WHEREAS**, the MVRPC's Board of Directors serves as the policy and decision making body through which local governments guide the MPO's transportation planning process for the Dayton Metropolitan Area; and

**WHEREAS**, all Federally funded transit and highway improvements within Greene, Miami and Montgomery County must be included in the region's Transportation Improvement Program (TIP) prior to the expenditure of Federal funds; and

**WHEREAS**, the SFY2024-SFY2027 Transportation Improvement Program was adopted on May 4, 2023; and

**WHEREAS**, MVRPC and ODOT have made numerous modifications to the programming documents for various projects resulting in the need for a SFY2024-SFY2027 TIP amendment; and

**WHEREAS**, the proposed amendment is consistent with the Region's long-range transportation plan; and

**WHEREAS**, this TIP amendment will not affect the regional air quality emission analysis of the SFY2024-SFY2027 TIP; and

**WHEREAS**, the MVRPC Public Participation Policy for Transportation Planning process allows for minor TIP amendments such as this to occur without separate public involvement meetings; and

WHEREAS, this amendment will result in a TIP that is in reasonable fiscal constraint

**NOW THEREFORE BE IT RESOLVED**, that the Board of Directors of the Miami Valley Regional Planning Commission hereby adopts **Amendment #8** to the <u>SFY2024-SFY2027 Transportation</u> <u>Improvement Program</u> as shown on the attached TIP Tables.

BY ACTION OF THE Miami Valley Regional Planning Commission's Board of Directors.

Brian O. Martin, AICP Executive Director Sara Lommatzsch, Chairperson Board of Directors of the Miami Valley Regional Planning Commission

Date

Celebrating 60 Years | 1964-2024



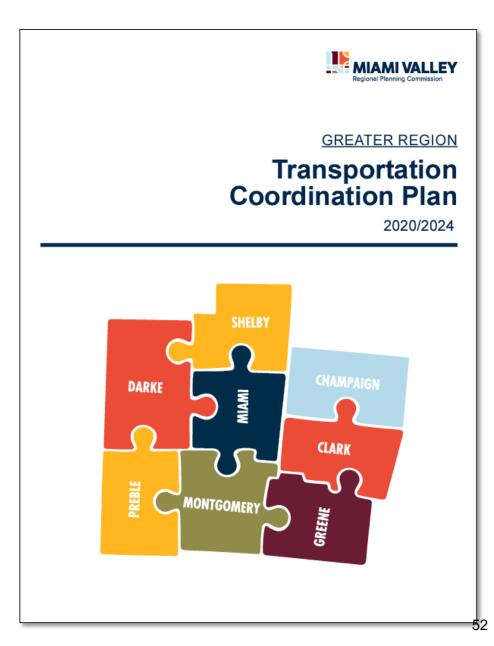
## MIAMIVALLEY

## **GRMI Plan Update 2024**

**Regional Planning Commission** 



## **Greater Region Mobility Initiative**



- Plan: roadmap for removing transportation barriers in an eightcounty region
- Council: transportation providers & users who work together to remove barriers
- Plan update: 2024-2028



New Promotional Video: mvrpc.org/mobility

# Regional Planning Commission

Shaping Our Region's Future Together



## **Greater Region Mobility Initiative Vision**

Promotes regional mobility by identifying and addressing transportation barriers. 



## **Greater Region Mobility Initiative Mission**

Aims to improve transportation services for those experiencing transportation barriers in an eight-county region through shared resources, improved coordination and enhanced services.



Image source: https://www.sharedmobilityprinciples.org/resources



## **Greater Region Mobility Alliance**

Brings together public, private, not-for-profit transportation, human service providers and transportation users to advance the mission and vision of the Greater Region Mobility Initiative.

Image source: https://www.sharedmobilityprinciples.org/resources

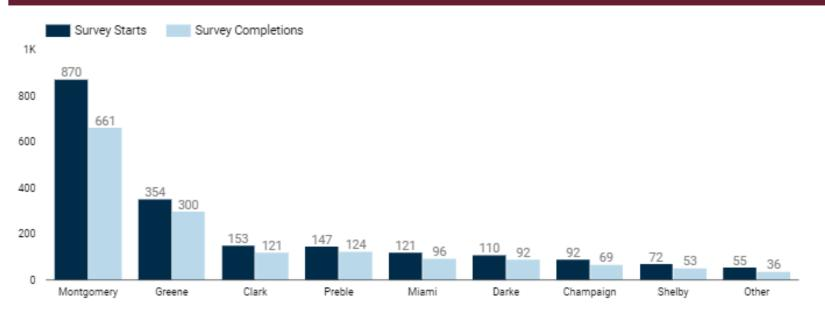




### **Public Survey Results**



#### **RESPONDENTS BY COUNTY**





## Public Needs Feedback

## Improving existing services

- Affordability & accessibility
- Scheduling & dispatching
- Service experience
- Awareness of existing services
- Education on how to use existing services

## Expanding & adding new services

- Service hours (mornings, nights, weekends)
- Service coverage (connecting new communities)
- Service options (adding new providers)



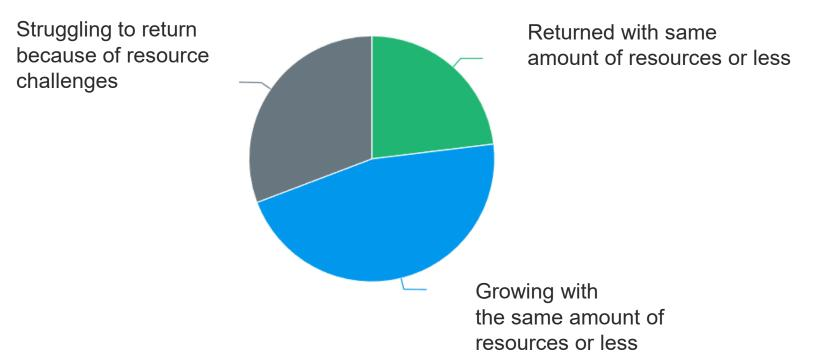
## **Possible Outcomes**

- Able to live independently & have more choices
- Reduce social isolation & loneliness
- Reduce missing critical doctor's appointments
- Increased access to food
- Increased access to employment



**Provider Survey Results** 

## Has your agency returned to pre-COVID demand in trips?





Provider Challenge Feedback

Providers struggle meet growing needs due to many resource challenges

- <u>Funding</u> flexibility in funding & mission
- <u>Staffing</u> retaining & hiring dynamic staff & volunteers
- <u>Fleet</u> maintaining & growing fleet
- <u>Scheduling</u> right balance staff to fleet & technology to equipment

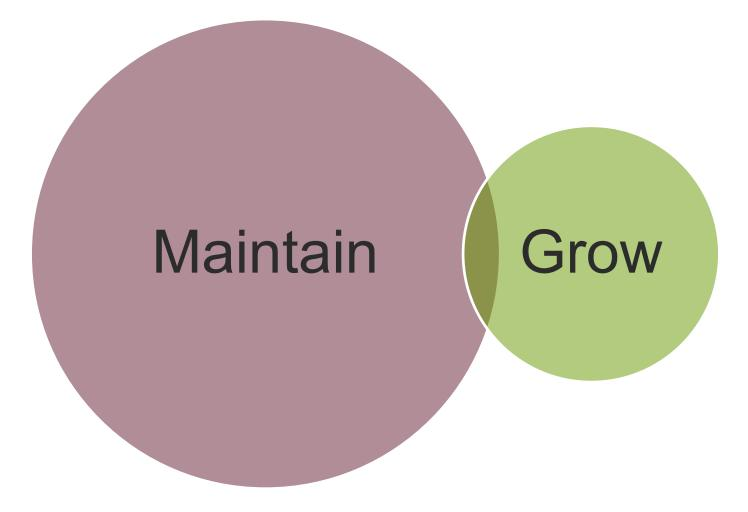


## **Possible Outcomes**

- Ability to meet the needs of the clients served
- Ability to maintain & grow as an agency
- Ability to be adaptable & nimble to an ever-changing environment
- Having a back-up or contingency plan in case of emergency

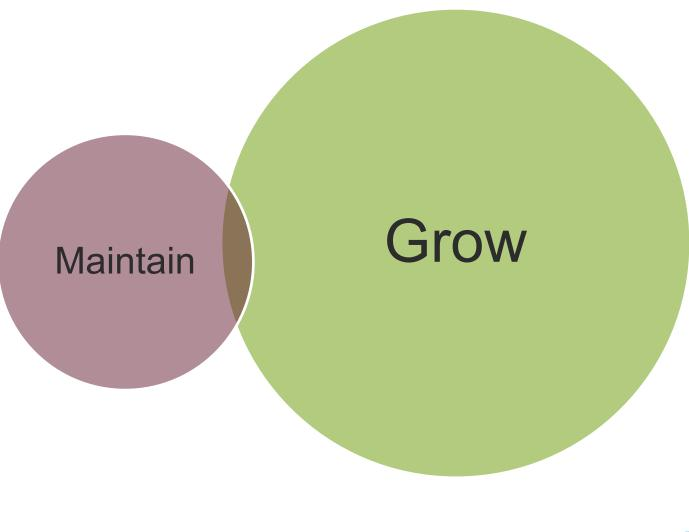


## **Post-COVID** Reality



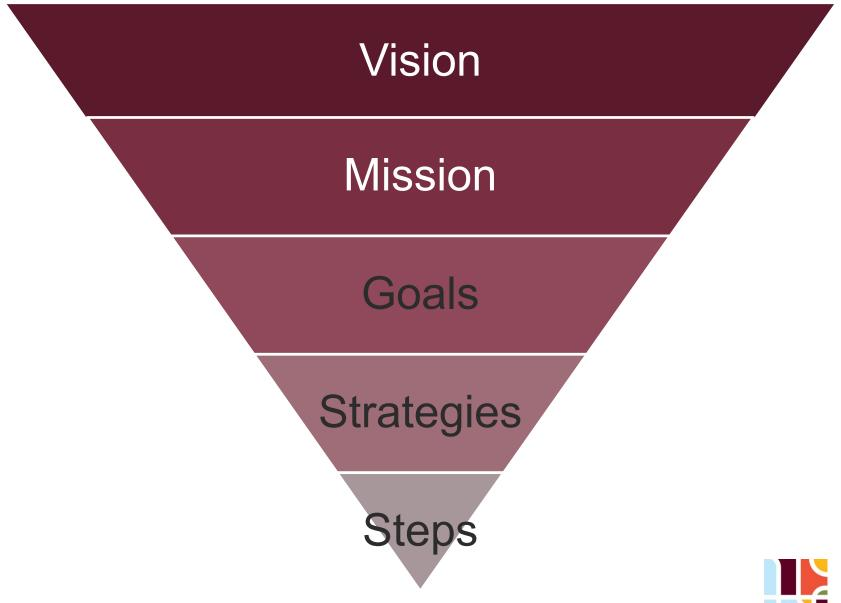


## Future Reality

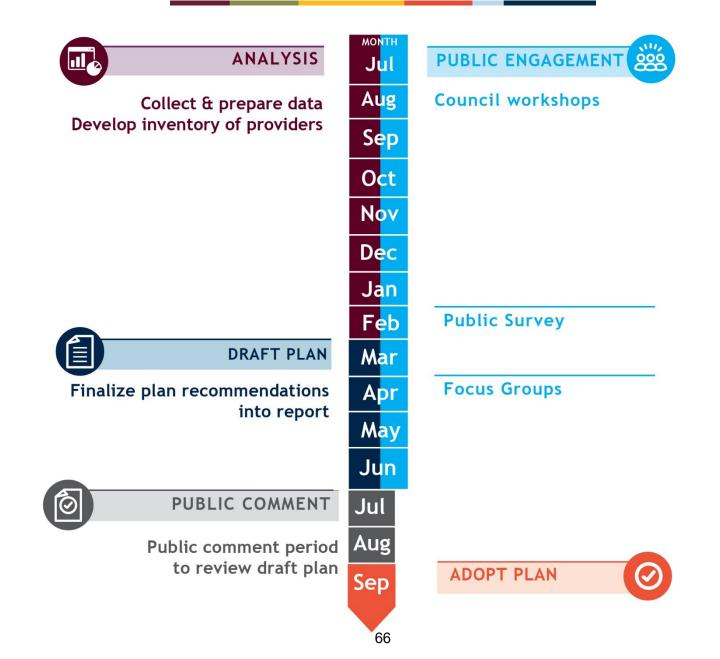




## Next Steps



## Timeline






## Questions







Air Quality Awareness & Rideshare Program Update

## Presented by Laura Dent



## Programs Funded by CMAQ

The **Congestion Mitigation and Air Quality Improvement Program or CMAQ** supports two important goals of the U.S. Department of Transportation: improving air quality and relieving congestion.

The Air Quality Awareness Program and Rideshare Program are both funded by CMAQ. As outlined in the guidelines, the goal of CMAQ-funded public education and outreach programs is to educate the public, community leaders, and potential project sponsors about trip planning and transportation mode choices, traffic congestion, and air quality.



## Air Quality Awareness Program

The Air Quality Awareness Program provides information about air quality in the Region and promotes actions to take to reduce air pollution.

When air quality is expected to be poor, MVRPC in conjunction with RAPCA (Regional Air Pollution Control Agency), activate air quality alerts to notify residents.

#### MiamiValleyAir.org | 937.223.6323



**Regional Air Pollution Control Agency** 



55

2 PM EST

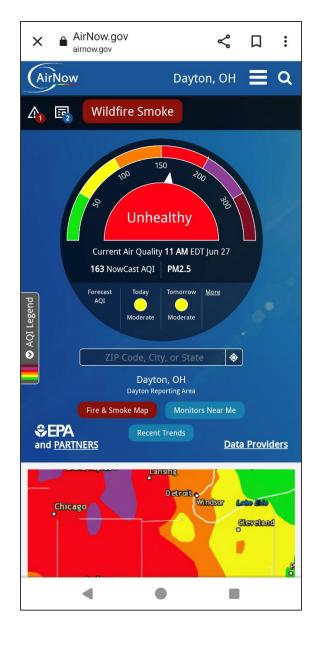
AirNow ≎EPA

Dayton



# Air Quality Alerts – Wildfires

- 9 air quality alerts in the month of June 2023
- First ever statewide Air Quality Alert activated by Ohio EPA on June 7, 2023



# Air Quality Alert Activation

How are residents notified of Air Quality Alerts?

MVRPC takes the following actions to activate alerts

- Press release to media partners
- Calls to local newsrooms
- Billboards copy changes to AQA Today!
- Newspaper Homepage and Website Homepage feature AQA logo and information
- Digital ads change to AQA Today
- Social media posts
- National Weather Service Wilmington activates alert on maps, NOAA radio broadcasts alert and social media post to 144k+ followers



## Area partners take action!



# Rideshare Program

The **Rideshare Program** promotes shared sustainable commute options through the statewide platform, GohioCommute.com.

GohioCommute.com allows users to form a carpool, vanpool or bikepool, transit and bike routes using ride matching. It is FREE to anyone who lives, works or attends college in Montgomery, Greene, Miami, Preble, Darke and Clinton Counties.

In support of the Rideshare Program goals, MVRPC provide updates on major construction projects in Region that may impact commutes and encourage visitors to the site to find alternate routes or transportation options MiamiValleyRoads.org

Drive Less Live More is a campaign to encourage the use of sustainable commute options for other trips like biking to lunch rather than driving or carpooling to the movies.





A Smarter Wav

MiamiValleyRideshare.org 937.223.SAVE



# **Employer Support for Commuters**

As more businesses look for way to support their workforce, we are working to connect with leaders to promote our resources to their team.

- Custom Network for commuters to their locations
- Custom materials to distribute to staff – Flyers, Breakroom tv features, newsletter articles
- Registration support services
- Virtual Webinar
- Custom Video introduction with tutorial
- Social media graphics



# Registration for Users

CLOSE Sign Up	CLOSE Sign Up	Sign Up
Account Home Work Employer Commute Other Home Address	Account Home Work Employer Commute Other Work Address	Account Home Work Employer Commute Other JOIN YOUR EMPLOYER NETWORK, IF AVAILABLE Q Find and join networks
Address Line 1	10 North Ludlow Street	You will be joining these teams and networks upon registration: Network Name Remove
Address Line 2	Address Line 2	MIAMI VALLEY REGION X Can't find your network? Contact gohio@morpc.org
City Select 🗸 Zip Code	Dayton Ohio 🗸 45402	EMPLOYER NOT IN THE LIST? CHOOSE THE COUNTY YOU WORK IN.
		DON'T WORK IN ANY OF THE ABOVE COUNTIES? CHOOSE THE COUNTY YOU LIVE IN.
		Work or Home county not in the list? Click here to contact your administrator

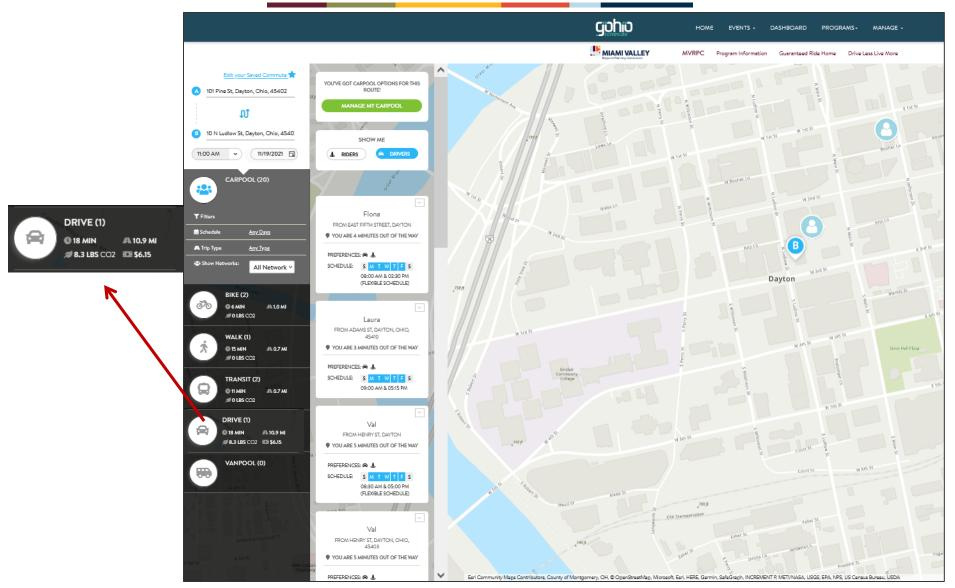


## GohioCommute.com User Dashboard

	<b>дорію</b> ном	E EVENTS - DASHBOARD PROGRAMS - I	MANAGE • Hi Laura! • LANGUAGE •
	Report Parting Contraction MVRPC	Program Information Guaranteed Ride Home Drive Less	Live More
		COMMUTES	COMMUTE OPTIONS
	From: 101 Pine St, Dayton, Ohio Leave By V 11/19/2021	10 N Ludlow St To: 10 N Ludlow St, Dayton, O 11:00 AM C AND 36° C C C C C C C C C C C C C C C C C C C	Easily compare transportation modes and find others to carpool, vanpool or bike together.
	WY CARPOOL CONNER Omembers	2 TRANSIT OPTIONS 0.7 mi, 11 min	VANAGE MY PROFILE
	WALK 0.7 ml, 15 min	2 BIKE OPTIONS	<sup>①</sup> 70
	DRIVE 0.9 mL4 min	↑ 11 BIKEPOOL OPTIONS	
	€ NOVEMBER 2021	YOUR TRIPS	
gram Outreac	s m t w t f s	DEBARTURE RETURN	



# GohioCommute.com User Dashboard





## **Custom Networks**

- Become a network administrator on GohioCommute.co m to assist and manager your staff in forming carpool, vanpools or bike routes
- Option to make network private where only the staff matches with others in the company

<b>giohio</b>	HOME EVENT	S 🗸 DASHBOARD	PROGRAMS - MAN	AGE 🗸	Hi Laura! <del>-</del>	LANGUAGE 🗸
Regional Planning Commission	MVRPC Program Info	ormation Guaranteed	Ride Home Drive Less Live	More		
DASHBOARD USERS Sinclair Commu Subnetwork of: MIAMI VALLEY REGION Overview Edit S			PC	Trip Plans		
2 107 MEMBERS			O MANAGE	RS		
NETWORK STATISTICS						
Q 0 TRIPS LOGGED	ALTERNA LOGGED	TIVE TRIPS	<b>O ft</b> DISTANCE LOGGED	☆	O ft	DISTANCE
O CALORIES BURNED		O Ibs		\$0.0 MONEY		

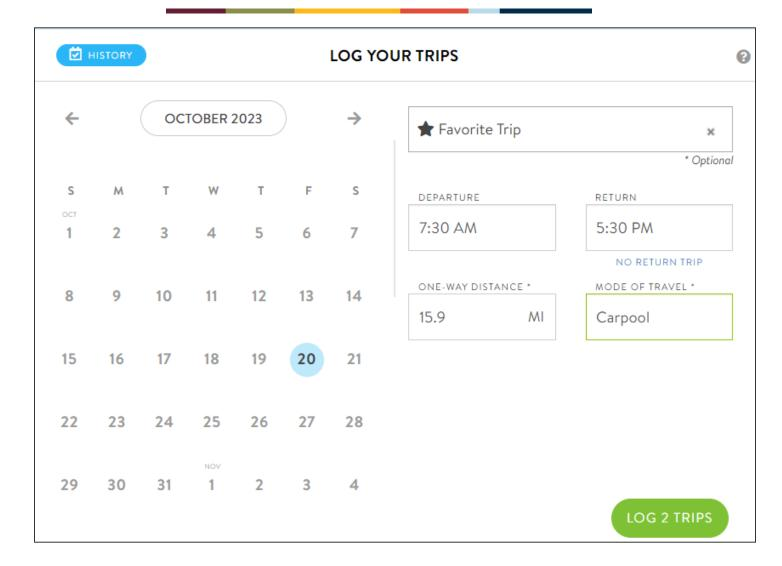


# Example Network

gohio		HOME EVENTS	- DASHBOARD	PROGRAMS+ M	ANAGE <del>-</del>	Hi Laura! <del>-</del>	LANGUAGE -
		RPC Program Inform	mation Guaranteed Ri	de Home Drive Less L	ve More		
	USERS NE	etworks	e - MVRP	С			
Overview	Edit Subnetwo	orks 0 Ma	nagers Membe		Trip Plans	D	
Marion	Celina		Marion	+	Fitter trip pla	ins	
	i yiliyi	4		, (j. 🖵		CTIVE MAP SYNC (106 C	E 106 RECORDS
Muncie		Bellefontaine	Delay Contraction	1.3	Posted By		
Anderson	Greenville	V	Westerville	Newark	From	Dakota Dr, Xenia	
New Castle		Springfiéld	Columbus	Zanesville	То	Third Street	
	Richmond (19)					Hard Street	
	Dayt	ion	Lancast	er ~	Details		
		188	. Circleville		Messages	0 Received	
	Middletown	4		Logan J	Created	May 1, 2017	
	* 3.son		Chillicothe		Updated	May 1, 2017	
1				Athens			
bus				Athens			
	Cincinnat		4 Jackson		Posted By		
	~~~~~~~~~~~~~~~~~~~~~~~~~~~~~~~~~~~~~~	4			Ву	Westhaven Drive, Troy	
bus Iour	~~~~~~~~~~~~~~~~~~~~~~~~~~~~~~~~~~~~~~	Ng. West Union	Jackson		By From	Westhaven Drive, Troy	
	~~~~~~~~~~~~~~~~~~~~~~~~~~~~~~~~~~~~~~	West Union	4 Jackson		By From To	Westhaven Drive, Troy Third Street	
	~~~~~~~~~~~~~~~~~~~~~~~~~~~~~~~~~~~~~~	-	Jackson		By From To Details	Third Street	
	~~~~~~~~~~~~~~~~~~~~~~~~~~~~~~~~~~~~~~	West Union	Jackson	Cr.	By From To	Third Street	
	~~~~~~~~~~~~~~~~~~~~~~~~~~~~~~~~~~~~~~	West Union	Jackson	Cr.	By From To Details Messages	Third Street	

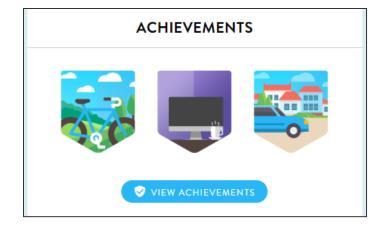


# Trip Logs

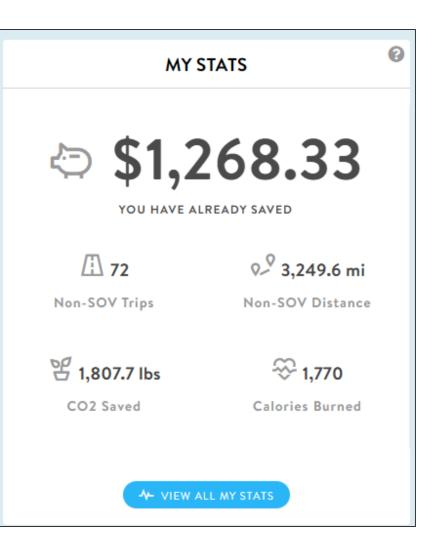




## Incentives for team



- Tracking the users impact and savings
- Contests with team
- Points for trying a new mode





## **DBJ Workforce Forum**









## **Dayton Business Journal Advertisement**



## Expand your employee benefits by offering commute resources from MVRPC!

Help your team save money, reduce stress, and contribute to a healthier environment.

Scan the QR code, email or call to connect with **MVRPC** about the free commute resources available like ride matching for those interested in carpooling or vanpooling together or route planning for those who want to walk or bike.

Provide your team with resources for a better commute!



rideshare@mvrpc.org 937.223.SAVE TTY/TDD: 800.750.0750





## Program Outreach Media Partners

Radio **WHKO WZLR** WHIO AM WDHT WROU WGTZ **WCLI** WING AM **WMMX WTUE** WCHD WZDA WBZI **WYSO** WTJN WDAO

TV WHIO-TV Key Ads WDTN Lamar WBDT Huntington Outfront **WKEF** DKEF **Print** Spectrum Cable **Dayton Daily** Spectrum News News Dayton Think TV Weekly News Dayton Magazine Digital Dayton Facebook **Business** Spotify Journal YouTube La Mega Nota Audio Go Pandora Hulu

#### **Billboards** Other

ViaMedia Marketing National Cinema Media Link Bike Share





# Future and Support

## **Future Outreach**

As companies increasingly prioritize workforce development and consider ways to support their employees' transportation needs, we will be continuing to offer support through networks on GohioCommute to help them form connections for carpooling or vanpooling.

Increasing our outreach channels for if/when air pollution is high for the region to ensure all residents know how this could impact their health while encouraging actions to reduce air pollution.

## **Marketing Support**

MVRPC staff are also available to help discuss your marketing strategies, help connect you to vendors or other marketing questions.



# **MVRPC Program Support to Members**

As an MVRPC member and partner, we can offer you a variety of support through the Rideshare and Air Quality Awareness Programs.

Here are a few examples:

- Attend community events to promote ways to reduce air pollution through actions and sustainable commute options
- Contact Businesses to assist with commute options for staff
- Content for e-newsletters
- Promotional items to distribute
- Event partnerships
- Presentations to groups or staff

Anything else? Let's talk!









# MiamiValleyRideshare.org MiamiValleyRoads.org MiamiValleyAir.org

Laura Dent – Director of Marketing and Public Outreach 937.531.6542 | Lhenry@mvrpc.org

# EXECUTIVE DIRECTOR'S UPDATE

From Brian O. Martin, AICP mvrpc.org



June 2024

### **Regional Transportation Planning Organization Holds First Steering Committee Meeting**



On Wednesday, May 15th, MVRPC hosted the inaugural meeting of the Regional Transportation Planning Organization Steering Committee (RTPOSC), marking a milestone for the RTPO pilot program. The meeting followed an update to the MVRPC agency bylaws, which was adopted by the Board of Directors on March 7, 2024. The amendment officially established the RTPOSC as a voting body within the MVRPC.

During the meeting, the Steering Committee members elected Preble County Engineer, R.

Kyle Cross, P.E., P.S. as the RTPOSC Chairperson. Additionally, Preble County Economic Development Director, Justin Sommer was appointed as the Vice-Chairperson.

The Steering Committee also voted to forward the 2050 Regional Transportation Plan (2050 RTP) to the Board of Directors for adoption at their June 6th meeting.

# The Darke, Preble, and Shelby counties' Regional Transportation Plan strives to improve the multimodal transportation system in a manner that supports enhanced accessibility and mobility for all people and freight resulting in a higher quality of life for its residents and economic development opportunities for the Region.

The 2050 RTP lists roadway, transit, bikeway/pedestrian, and transportation alternative projects that reflect the region's shared values from various stakeholders in the region, including local elected officials, planners, engineers, business community, special interest groups, and the general public. The Plan also reflects current and projected land use patterns, regional demographics, and economic, environmental, and traffic patterns.

The complete report for the 2050 RTP can be found at rtpo.mvrpc.org

The RTPOSC will play a vital role in collaborating with MVRPC staff and advising the Board of Directors on technical issues and other delegated matters within the RTPO jurisdictions of Darke, Preble, and Shelby Counties. This new structure aims to enhance regional coordination and improve transportation planning and implementation across these communities.

## 41st DDC Fly-In Nets Record Attendance in Washington, DC



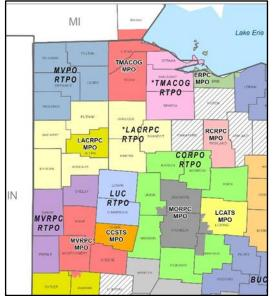


This week from May 13 – 15, 2024 provided an excellent opportunity to speak with one voice together and with our elected U.S. Senate and House officials in our Nation's Capital, Washington, D.C. The annual DDC Fly-In had outstanding discussions among once in an opportunity expert speaker on National Defense Policy, International geopolitics, development successes in Ohio, and others. The conference was held primarily at the historic Mayflower Hotel Autograph Collection in downtown as well as at other venues including Georgetown Law School, and on Capitol Hill. <u>https://daytonregion.com/community-leader-fly-in/about-fly</u>

It was good to see many of our members and partners from various jurisdictions, companies, and organizations as well. It was a great opportunity to have a discussion with people that I see often as well as others that I had just met. It was a pleasure to visit with the staff of our Senators and U.S. Representative Turner to discuss the Greene Connect bikeway project in pursuit of \$25M for projects that will improve connections between Yellow Springs and Clifton, Xenia, and Bellbrook-Sugarcreek Township.

I am honored to serve on the DDC Board of Trustees and I look forward to attending again next year.

## "Western Wall" of Regional Councils Pledge to Meet Quarterly



The Executive Directors from Toledo, Lima, and Dayton met via zoom this week on 5/17/2024. It was an introductory meeting because two of the three EDs are approaching their first anniversary on the job. Tara Reynolds Bales (Lima-Allen Co. LACRPC) and Sandy Spang (Toledo TMACOG) met with me just to get to know one another. We're from unique and different backgrounds showing clearly that our regions are made up of local officials that consider their current issues and future needs when hiring an Executive Director. Commonalities include all three are working to form RTPOs among counties adjacent to their MPO counties as we did here in the Miami Valley (see map). I look forward to continuing to working together, providing advice from our experiences, and learning more about nearby Regions. Just as we often work with Springfield-TCC, LUC, and OKI often on broad regional matters, there are many diverse topics that we can work on with partners just a bit farther away.

## MVRPC's Fabrice Juin Recognized at Dayton Business Journal's Forty Under 40 Event



MVRPC staff was honored to join Fabrice Juin, MVRPC Regional Equity Initiative Project Manager, at his induction ceremony into the Dayton Business Journal's Forty under 40. This award celebrates the achievements of young professionals making significant contributions to the region. Nominated by MVRPC's Executive Director, Brian O. Martin, Fabrice joined a distinguished group of honorees at the ceremony held on May 16, 2024, in the Apollo Room at Wright State University. The evening included networking and dinner, where attendees recognized the achievements of the Forty under 40 honorees. During his acceptance speech, Fabrice thanked his mentors, Brian Martin and Rap Hankins, for their guidance, and

his colleagues for their support. As the manager of MVRPC's Regional Equity Initiative, Fabrice promotes equity across the Miami Valley Region. The Regional Equity Initiative is a coordinated effort by MVRPC, member communities, and partners to strengthen the Miami Valley by correcting policies; reforming institutions; and closing the gaps that undermine, sustained quality of life improvements for underserved communities and minority populations.

We congratulate Fabrice on this well-deserved recognition and look forward to his continued impact on the region!

## Five Rivers MetroParks Bike to Work Day

MVRPC's Rideshare Program supported Five Rivers MetroParks Bike to Work Day held on Friday, May 17, 2024 at Riverscape Metropark. Even with constant rain, over 300 cyclists braved the weather to show their support for cycling rather than driving to work!



Each year, this event is a celebration of cycling and commuting by bike to reduce air pollution and traffic congestion. Attendees enjoy a free pancake breakfast, which they must catch as it's tossed to them off the grill, and visit vendor booths for information about bike resources in the community. MVRPC staff distributed bike light kits, clip-on safety lights, and the most current bike map. For more information about bike commuting in the Region, visit MiamiValleyRideshare.org."

### Miami Valley Leaders Gather to Advance Age-Friendly Initiatives



On May 8th, MVRPC and The Dayton Foundation teamed up to host the Miami Valley Age-Friendly Summit where 100+ civic, nonprofit and business leaders explored best pathways to support happy and healthy aging throughout our region.

This video provides a glimpse at the remarkable conversations that unfolded: https://youtu.be/srHK3jVfFBk?si=qkWQEyFqNYMfFmR2

Grant funding is now available to support new communities joining the Miami Valley Age-Friendly Network. Details and the grant application can be viewed/downloaded at:

https://www.mvrpc.org/regional-initiatives/regional-livable-and-age-friendly-communities-initiative/miami-valley-age-friendly-network

## **Grants & Funding Resources**

On a monthly basis MVRPC is highlighting funding opportunities for eligible cities, counties, and townships on our website that could benefit the Region. We include a description, contact information and program links. We have also listed other valuable resources for finding funding opportunities for our regional jurisdictions and organizations. See more at: <a href="mailto:mvrpc.org/grant-and-funding-opportunities">mvrpc.org/grant-and-funding-opportunities</a>

This month we are featuring information on:

- NEA Grants for Arts Projects 2, FY2025 Deadline: July 11, 2024
- Clean Heavy-Duty Vehicles Grants Deadline: July 25, 2024

If you have any questions, please contact Kathryn Youra Polk at <u>kyourapolk@mvrpc.org</u> or 937.223.6323.

## MiamiValleyGovJobs.org



MiamiValleyGovJobs.org is a one-stop website for candidates seeking positions with a public agency in the Miami Valley. This service is provided for MVRPC member organizations and partners at no cost. Posting your positions on <u>MiamiValleyGovJobs.Org</u> increases visibility of your positions and expands your candidate pool. Each job post will be displayed with your organization's logo and a link to your website where candidates can find more information.

To post a position with your organization, please email your posting to <u>JobBoard@MVRPC.Org.</u>

## **Upcoming MVRPC Events and Meetings in June 2024**

Please check the agency calendar on <u>www.mvrpc.org</u> or contact Savannah Diamond at <u>sdiamond@mvrpc.org</u> or 937.223.6323 for the status of your meeting.

Date	Time	Meeting	Staff
6/4/2024	10:00 a.m.	Greater Region Mobility Initiative	S. Anderson
6/6/2024	8:30 a.m.	Executive Committee	S. Diamond
6/6/2024	9:00 a.m.	Board of Directors	S. Diamond
6/14/2024	10:00 a.m.	Regional Active Transportation Committee	M. Lindsay
6/18/2024	2:00 p.m.	Panel Discussion on Planning for Housing Recovery After a Natural Disaster	E. Baxter

\*Meetings are sometimes canceled. Visit mvrpc.org for up to date meeting information.